



# Manor Road / Richmond

Arboricultural Appraisal & Implications Assessment

ACS (Trees) Consulting December 2022 Arboricultural consultants, providing surveys and advice for development planning, safety and law www.acstrees.co.uk

ACS (TREES)

# Arboricultural Report (Revised)

# Planning and Development

Arboricultural Appraisal and Implications Assessment

Project Name and Address	Homebase Site, Manor Road, Richmond											
Prepared for	Avison Young	Project Ref	-									
ACS Ref	ha/aiams13/22/manorrd	Client	Avanton Richmond Development Ltd									
Prepared by	Hal Appleyard Dip. Arb (RFS), F.Arbor. A. MICFor RCArborA											
Report Date	22 <sup>nd</sup> December 2022											



Tree Tops | 2 Redwood Mount | Reigate | Surrey | RH2 9NB

T: 01737 244819

London – Office Eighty-Five | 272 Kensington High Street | London | W8 6ND

taly I



Registered Consultant

Hal Appleyard is an Arboricultural Association Registered Consultant and a Chartered Forester



# List of Contents

1.0	Introduction & Scope
2.0	Site and Trees
3.0	Tree Protection Methods & Site Monitoring
4.0	General Site care (tree protection)

## Appendices

1.	Tree Survey Schedule (BS5837:2012)
2.	Tree Survey and Protection Plan TPP2a_MR Rev B
3.	Recommended tree protection fencing and ground protection
4.	Example of site monitoring record

### **Executive Summary**

The existing Homebase site, which comprises a retail warehouse, car parking and access roads for delivery vehicles, is to be re-developed. A summarised description of the proposal is: the demolition of the existing buildings and for the construction of a residential-led redevelopment for flexible retail, community and offices together with car and cycle parking and landscaping. The site supports a tree stock comprising relatively small trees, some which are included within a tree preservation order (TPO). A total of 64 existing tree records have been gathered.

This revised arboricultural report assesses the quality of the existing tree stock and the implications of the proposed development upon trees and their mark upon the landscape. The TPO dates to 1993, which coincides with the likely planting of the trees currently at the site throughout the car parking area. The proposals will include the replacement of the current tree stock with the exception of one planted (T40.04) and four self-seeded trees (T40.03 and T55-T57) at the western boundary as well as twelve off-site trees to the south-east of the site (T41-T52).

This amended proposed development is coupled with a more robust and diverse new tree planting and landscaping scheme. It will include the planting of 141 new trees, which is an increase in tree quantity by 77 individuals. The replacement and additional trees will enhance the quality of the landscape provided by trees, which is currently stressed and underdeveloped, resulting from the poor planting environment typical of the time. The contribution of the proposed landscaping and trees will be recognised both immediately and into the future.

 $\ensuremath{\textcircled{\text{\scriptsize C}}}$  Dec. 2022 No unauthorised reproduction of any part of this report is permitted.



# **1.0** Introduction and Scope

1.1 On behalf of Avanton Richmond Development Ltd, a detailed planning application (ref. 19/0510/FUL) was submitted to the London Borough of Richmond Upon Thames (LBRuT) in February 2019 for the redevelopment of the Homebase store at 84 Manor Road, North Sheen. The application was considered at LBRuT Planning Committee on 3 July 2019 and was recommended for refusal by LBRuT officers. The Planning Committee resolved that they were minded to refuse the Application in line with the officer's recommendation for six reasons relating to affordable housing; design; residential amenity; living standards; energy; and absence of a legal agreement. On 29 July 2019 the Mayor issued a Direction pursuant to Article 7 of the Town and Country Planning (Mayor of London) Order 2008 and powers conferred by Section 2A of the Town and Country Planning Act (1990) that he would act as the LPA for the purposes of determining the Application. The proposals were amended following discussions with the Greater London Authority (GLA) and a revised scheme was submitted in July 2020. In October 2020, at a Mayoral Representation Hearing, the Mayor resolved to grant planning permission, subject to conditions and a Section 106 Agreement.

Due to technical considerations and changes to the policy context, the proposals have been thoroughly reviewed by the Applicant to ensure they comply with the most up-to-date policy context. The changes are minor in nature and relate to affordable housing, internal layouts, site levels, landscaping, and energy.

The description of the development remains unchanged from that considered at the Mayoral Representation Hearing in 2020 and is as follows:

Demolition of existing buildings and structures and comprehensive phased residential-led redevelopment to provide residential units (Class C3), flexible retail /community / office uses (Classes A1, A2, A3, D2, B1), a police facility (Use Class B1), a bus layover with driver facilities (Sui Generis Use), provision of car and cycle parking, landscaping, public and private open spaces and all other necessary enabling works.



The amended scheme is referred as the 'Amended Proposed Development' and its previous iteration that was considered is referred to as the 'Original Proposed Development'.

- 1.2 The proposed construction is to be undertaken in the vicinity of trees included within a TPO dated 1993. The implications upon the trees and the methods for tree protection and preservation during demolition, ground works and construction are set out in this report and which includes a requisite tree protection plan.
- 1.3 I have been appointed on behalf of the site owners as a competent and qualified arboricultural consultant to provide this report and to supervise any works that may have the potential to affect the protected and retained trees.
- 1.4 The trees were first inspected on 4th October 2018 and re-visited on 8<sup>th</sup> August 2022. The latest site visit survey findings can be found in Appendix 1. The details are provided in accordance with the guidance set out in BS 5837:2012 'Trees in relation to design, demolition and construction- Recommendations' (the BS) and an extract from that guidance is appended herewith. The root protection areas (RPAs) of the relevant trees are indicated upon the plans.

# 2.0 The Site and Trees

- 2.1 The site comprises retail shops, storage areas and car parking with associated access roadways. The site is adjoined upon the eastern side by Manor Road and to the west by railway land. Railway land also adjoins the site to the south and south-east. Small trees and soft landscaped areas exist within the car parking bays and at the very edges of the site.
- 2.2 The site is broadly flat, and no significant inclines occur in any direction. With a quick reference to the on-line British Geological Survey maps, the soil at the comprises sand and gravel as the superficial level, over London Clay formation.





2.2 The BS details of the trees are provided within the tree survey schedule at Appendix 1 and their corresponding positions are shown on the tree protection plan included at Appendix 2.

2.3 Table 1 Summary of tree data by BS grade (colour coded in line with the BS	nary of tree data by BS grade (colour coded in line with the B	1 Summary of tree data by BS grade (colour coded	in line with the BS
--	--	--	---------------------

Total Tree records 62	Α	В	С	U
	0	10	50	4
% of Total	-	16%	78%	6%

- 2.2 Trees at the site are covered by an Area tree preservation order (TPO). I have identified the two Areas (A1 and A2) upon the tree survey and protection plan at **Appendix 2**. Two dead trees, T1 and T10 are not protected by the TPO. Trees which grow outside the Areas are not protected.
- 2.3 I note that the TPO plan is dated 1993 (See Fig. 2 below) and consequently, the trees extant at the time the TPO was served, and within the Areas, are protected.

 $\ensuremath{\textcircled{\sc ber}}$  Dec. 2022 No unauthorised reproduction of any part of this report is permitted.



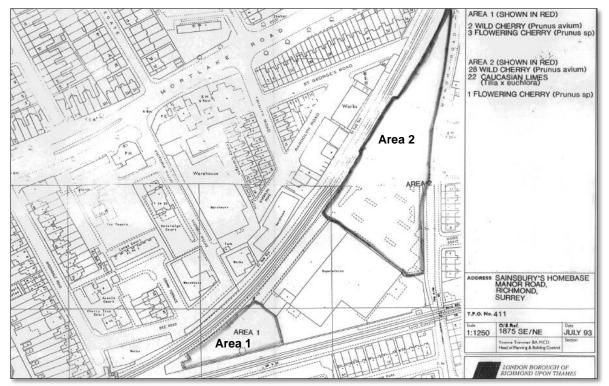


Fig. 2 TPO Areas 1 and 2 - 1 South and 2 North.

- 2.4 The majority (nearly 80%) of the recorded trees are low quality, 'C' grade individuals, which are standard landscape planting at the time the area was developed. A small number qualify for the higher, moderate grading of 'B', simply owing to their somewhat larger size and limited number of defects. There are no 'A' grade, high quality trees. The trees provide a low collective contribution to the landscape owing to their mediocre quality and low stature.
- 2.5 The trees are planted in rather confined or constrained planting areas, which has doubtless restricted normal root growth. This may account for their relatively modest dimensions having been established, I assume, in the early 1990s. Under normal or better growing conditions, the trees would normally have attained larger dimensions over the twenty-five years of growth since planting.
- 2.6 A number of trees are not located within the site and these have been recorded in the schedule. Trees which are rooted beyond the site boundary are exclusively within the railway land to the west and south-east of the site. Roots of both on and off-site trees will have been modified in their form by the presence of local, subterranean structures such as foundations or retaining structures. This applies



to both the boundary trees and those growing within the planting pits in the hardstanding areas.

- 2.7 Four dead trees are included in the survey, which should be removed irrespective of any development for general site safety and maintenance reasons.
- Fig. 2 Poor quality trees associated with a poor planting and growing environment



T58, T59 and G60 at the north of the site



2.6 Some slightly larger trees have developed at the eastern side of the site near to Manor Road. The Cherry trees hang low and spread over the pavement and highway and the Lime trees are ill-suited to car parking areas, where the sticky Honey Dew is exuded from aphids attracted to the source of sap from the summer leaves, which promptly alights upon cars in their vicinity.

 $\ensuremath{\mathbb{C}}$  Dec. 2022 No unauthorised reproduction of any part of this report is permitted.





Fig. 4 Cherry trees and Lime trees are not the best choice for the location

 $\ensuremath{\textcircled{\sc be}}$  Dec. 2022 No unauthorised reproduction of any part of this report is permitted.



Tree Works (Spec.)	Tree Nos	Visual Landscape Impact of Works*	Space Available for Replacement Planting(Y/N)	Comments
Fell and replace (Sp6)	1-40, 53 & 54	Medium	Y	Replacement trees better suited the location and planted in an environment conducive to tree root development and tree growth
Crown lift to 3m (Sp4); Cut back to boundary (Sp2.1)	55-57	None	-	Branches over-hanging site
Total		Medium		Subject to re-planting
Total No of A2 TPO trees - 45	Tree Ids.	TPOs to be removed	To be planted	% increase in tree stock
42 - (3 x dead trees T1, T6 & T10 not incl. in TPO)	T1-T40 (excl.T1, T6 & T10), 53,54,58,59,60	T2-T5, T7-T9, T11-T40, T53, T54 (Total 39)	141	<ul> <li>99 Replacement trees</li> <li>77 Added trees; (22</li> <li>retained trees)</li> <li>110% increase in tree</li> <li>numbers</li> </ul>
No of TPO trees to be removed by BS Grade	A - 0	B - 9	C - 33	U – 3 (Excl. from TPO)
Trees retained	A - 0	B – 0	C - 15	U - 0

### Table 2 Proposed Tree Works including Tree Replacements

\*This is a preliminary visual appraisal based upon the opinion of the author having inspected the trees in the context of their current surroundings. – None (no change or beneficial impact) Negligible or indiscernible difference to treed landscape; Low – Noticeable but mitigated by retention of other landscape trees and features; Medium – Obvious but temporary alteration to the treed landscape; High – Obvious and permanent alteration to the landscape.

Visual receptors include the public or community at large, residents, visitors or other groups of viewers together with the visual amenity of potentially affected people.

### Specifications for recommended tree works (not all listed specs. may be applicable):

### General Notes upon tree works proposed as part of this report and project

All or any tree work is to conform to BS 3998:2010 'Tree work – Recommendations' and with current arboricultural best practice. Tree works are to be undertaken by a professional and specialist arboricultural contractor, who carries the appropriate experience and insurance cover, equipment and PPE. All works and processes are to comply with all relevant Planning, Wildlife, Environmental, Conservation and Health and Safety legislation.

Sp1. Crown reduction will include reducing the height and spread of a tree's canopy (branching structure) whilst retaining the tree's natural tree form (species determined). The amount of reduction is described in linear metres e.g. 2m (from 6m to 4m radial spread) or 3m (from 15m to 12m tree height). Crown reduction work will be undertaken for a specific purpose, which may include containing tree growth in a given location or reducing wind purchase and stress.

Sp2. Part reduction (selective pruning) includes pruning back from structures or boundaries and which is normally applied to no more than two sides of a tree's canopy. The amount of pruning is © Dec. 2022 No unauthorised reproduction of any part of this report is permitted.



specified in metres. The result form will be even and provide a framework for re-growth in an even form. The extent of pruning will not impinge upon tree condition and seek to preserve so far as possible, the natural outline of the tree, which is species determined. All pruning cuts are to be made to a suitable growing point (secondary shoot) or removed from the parent branch or stem and no inter-nodal cuts are to occur.

Sp2.1 Any branch shortening work, (including as part of crown reduction work) will be conducted by pruning back to a suitable growing point, e.g. a shoot or smaller branch, which can continue to support branch growth.

Sp3.Crown Cleaning involves the removal of all dead wood small and large diameter, stubs and broken branches. Some small, densely arranged shoots (including epicormic shoots) will be thinned out or removed as recommended.

Sp4.Crown lifting includes the removal of the lowest lateral branches and shoots, (which would not result in irrevocable tree injury), to a specific height above ground level measured in metres.

Sp5.Crown thinning involves the removal of sub-lateral (secondary) branches to appropriate branch/shoot unions, removal of dead and damaged (crossing branches) with a view to reducing the crown density by a specified %, normally no higher than 30%.

Sp6.Felling involves the careful removal of a tree to ground level (or other specified height), either in sections or in one unit (straight felling). The method of felling will be suited to the constraints of the site and judged by the competent operator undertaking the task. Removing the stump may be part of the requirements and this will be carried out using a mechanical stump grinder where accessible.

Sp7.Pollarding means the removal of all stems and branches to a given point above ground level. Re-pollarding means removal of all re-growth to but not beyond the point of previous pollarding.

Sp8.Root pruning is to be carried out or supervised by a competent person (arboricultural contractor). Only sharp and specific pruning tools will be used for the root pruning exercise. No roots are to be pruned if it is considered that their loss (or shortening) will adversely impact upon tree condition or anchorage, immediately or in the future. Any exposed roots will be covered with a material to prevent desiccation. All exposed cut root surfaces will be made as small as possible. If possible roots will be pruned back to side shoot.

Sp9.Coppicing refers to the practice of cutting the stems to a point above ground level to create a 'coppice stool'. The process is normally carried out on a cyclical basis and to tree species, which respond to this type of management e.g. Sweet Chestnut, Hazel, Ash or Hornbeam.

Sp.10 Removal of Epicormic Growth and Suckers (Brashing). Epicormic growth is any amount of shoots arising from activated buds situated at bole of the tree and on the main stem(s), the base of the crown. Sucker growth is shoots arising either from the bole of the tree or from roots belonging to a tree. Epicormic Growth, Suckers and low branches shall be removed by use of a hand saw or secateurs to a height above ground level of no less than 2.5m.

 $\ensuremath{\textcircled{\texttt{C}}}$  Dec. 2022 No unauthorised reproduction of any part of this report is permitted.



Tree Ident.*	Landscape Contribution	Implications /Impact	Mitigation measures	Impact Assessment**
1-40,53, 54	Medium and Low	Remove and replace to enable construction	1. Replacement tree planting with trees of a size to make a visual and ecological impact (e.g. circa 20-35cm girth)	Neutral to Positive
58-60	Medium and Low	Construction remote from trees	<ol> <li>Erect tree protection during construction</li> <li>Monitor tree protection</li> <li>Specialist supervision during landscaping</li> </ol>	Neutral
40.3,40.4, 41-51, 55- 60	Low	Retained, protected and off-site trees	<ol> <li>Erect suitable protection</li> <li>Carry out pruning works in accordance with BS3998:2010</li> <li>Monitor protection during project</li> </ol>	Neutral

# Table 3 Summary of Implications of Construction on Trees\*

\* Main trees selected for comment included above. Refer to previous notes on other trees.
 \*\* Negative – adverse impact upon trees and landscape; Neutral – no material impact (negative or

positive); Positive - improvement (potential) to tree quality and landscape

# 2.7 I have had due consideration to national, regional and local plan policies with regard to trees and woodlands, particularly:

# i) NPPF 2021

## **'15. Conserving and enhancing the natural environment**

174. Planning policies and decisions should contribute to and enhance the natural and local environment by:

a) protecting and enhancing valued landscapes, sites of biodiversity or geological value and soils (in a manner commensurate with their statutory status or identified quality in the development plan);

b) recognising the intrinsic character and beauty of the countryside, and the wider benefits from natural capital and ecosystem services – including the economic and other benefits of the best and most versatile agricultural land, and of trees and woodland;

c) maintaining the character of the undeveloped coast, while improving public access to it where appropriate;

d) minimising impacts on and providing net gains for biodiversity, including by establishing coherent ecological networks that are more resilient to current and future pressures;

e) preventing new and existing development from contributing to, being put at unacceptable risk from, or being adversely affected by, unacceptable levels of soil, air, water or noise pollution or land instability. Development should,

wherever possible, help to improve local environmental conditions such as air and water quality, taking into account relevant information such as river basin management plans; and

f) remediating and mitigating despoiled, degraded, derelict, contaminated and unstable land, where appropriate.



Response:

The proposals comply with the above plan policy because it seeks to both protect and enhance the landscape (trees) by retaining established trees where possible and by substantially increasing the number of trees (from 64 to 141), which is a net gain of 73 (reference items a), b) d)).

# ii) Policy G7 Trees and woodlands of the London Plan 2021

A - Trees London's urban forest and woodlands should be protected, and maintained, and new trees and woodlands should be planted in appropriate locations in order to increase the extent of London's urban forest – the area of London under the canopy of trees.

B - In their Development Plans, boroughs should:

1) protect 'veteran' trees and ancient woodland where these are not already part of a protected site

2) identify opportunities for tree planting in strategic locations.

C - Development proposals should ensure that, wherever possible, existing trees of quality value are retained. If planning permission is granted that necessitates the removal of trees, there should be adequate replacement based on the existing value of the benefits of the trees removed, determined by, for example, itree or CAVAT or other appropriate valuation system. The planting of additional trees should generally be included in new developments – particularly large-canopied species which provide a wider range of benefits because of the larger surface area of their canopy.

# Response:

The development project complies with the above policy also, because the existing tree stock is generally poor. Having been planted 25-26 years ago the trees are small and weak having grown only marginally since planting. The proposals seek to provide new, vigorous trees planted in contemporary manner to allow the full development of canopies for a significant improvement to the extent of canopy cover currently provided by the tree stock.

# iii) Policy LP16 of LBRuT Local Plan 'Trees, Woodland and Landscape'

A.The Council will require the protection of existing trees and the provision of new trees, shrubs and other vegetation of landscape significance that complement existing, or create new, high quality green areas, which deliver amenity and biodiversity benefits.

B.To ensure development protects, respects, contributes to and enhances trees and landscapes, the Council, when assessing development proposals, will: 1. resist the loss of trees, including aged or veteran trees, unless the tree is dead, dying or dangerous; or the tree is causing significant damage to adjacent structures; or the tree has little or no amenity value; or felling is for reasons of good arboricultural practice; resist development that would result in the loss or deterioration of irreplaceable habitat such as ancient woodland;

2. resist development which results in the damage or loss of trees that are considered to be of townscape or amenity value; the Council will require that site



design or layout ensures a harmonious relationship between trees and their surroundings and will resist development which will be likely to result in pressure to significantly prune or remove trees;

3. require, where practicable, an appropriate replacement for any tree that is felled; a financial contribution to the provision for an off-site tree in line with the monetary value of the existing tree to be felled will be required in line with the 'Capital Asset Value for Amenity Trees' (CAVAT);

4. require new trees to be of a suitable species for the location in terms of height and root spread, taking account of space required for trees to mature; the use of native species is encouraged where appropriate;

5. require that trees are adequately protected throughout the course of development, in accordance with British Standard 5837 (Trees in relation to design, demolition and construction – Recommendations).

# Response:

The development project complies with this local plan policy because; the individual trees, which are identified for removal, are of little or no amenity value; the proposals do not affect veteran or ancient trees; the proposals do not affect retained trees of amenity contribution; the proposals include trees located at sustainable locations and; the proposals include a significant enhancement to the existing tree stock both in numbers (approx. 110% increase) and canopy cover. No off-site tree contribution is necessary because adequate space has been provided for an increase in the tree stock within the development.

# 2.8.0 Analysis

- 2.8.1 It is made clear in national (NPPF 2021), regional (London Plan 2021) and local (LBRuT Local Plan) Policies, that new development is, where it is appropriate, to assess, plan for, protect and preserve trees and woodlands, and developments are to make provision of effective landscaping to incorporate new and replacement trees in order to sustain the green infrastructure of the locality.
- 2.8.2 42 trees are to be removed of which 39 are included in an Area TPO (Area 2). However, significant provisions for new trees and additional soft landscaping, forms and integral part of the proposals. 141 new trees are proposed to be planted throughout the site, which is an increase to that of the former iteration by 28 trees. The trees are proposed in locations where no trees currently exist, toward the southern part of the site for example. Coupled with protection of the retained on and off-site trees (those which are included in the surveys), the proposals meet the objectives of the policies by protecting and enhancing the quality of the landscape.



- 2.8.3 With respect to item 3 of LP16 this project provides a total of 42 replacement trees and provides 99 additional trees. 22 trees are retained and protected. This equates to a 65% net increase in tree numbers across the site. I conclude, owing to the expected and planned increase in tree quantity, quality and canopy cover to that which currently exists, that a Capital Asset Valuation System (CAVAT) assessment is not required for this project.
- 2.9 With reference to the summary Table 3 above, the quality of the trees is generally low to poor with a few exceptions, which are of moderate quality (e.g. T15, T19, T24, T26, T28, T38, T39, T40, T53 and T54), where trees have grown more evenly and/or slightly larger. The removal of the existing trees and redevelopment of the site provides an opportunity to install new trees with better prospects of development by using modern planting techniques, larger tree stock at the time of planting and a much wider and more interesting pallet of species. A tree planting and landscaping scheme, which provides ecological and other amenity benefits will be a positive contribution to the landscape and area in general, both at the time of planting and for the long term. Under these circumstances, I conclude the proposals comply with all relevant plan policies.

# 3.0 Recommended Tree Protection Methods (preliminary)

- 3.1 Although an appropriately-worded planning condition, controlled by the LPA would generally cover the implementation of construction and tree protection and management, I have set out a preliminary tree protection methodology here.
- 3.2 In order to afford protection from general construction processes associated with the demolition and construction project, it will be necessary to erect robust tree protection fences/barriers (normally wire mesh panels) in the position indicated on the Tree Protection Plan at **Appendix 2** (TPP2a\_MR Rev B). A recommended example of the type BS grade tree protection is included at **Appendix 3**. It will be prudent to ensure that all materials and equipment are transported to and from the site via the dedicated 'construction route' as indicated upon the tree protection plan.



- 3.3 Following erection of the tree protection fencing/barriers and following the completion of the tree works, I recommend installing the ground protection (refer to the TPP) to ensure that roots under the surface are not damaged by compaction during regular passing by operatives and light machinery. I have included recommended examples of ground protection at **Appendix 3** also.
- 3.4 Where trees are retained and new hard and or soft landscaping is proposed, manual digging near trees may be required. The methods of manual digging near trees is described with **Appendix 5** but for clarity I have set out the procedure below, which is to be overseen by the appointed arboricultural consultant:
  - Clearly mark out the area for hand dig (using biodegradable marker paint) (see TPP)
  - ii) Use hand tools (forks and spades) to remove the spoil and deposit beyond RPA.
  - iii) Identify roots to be retained by brushing or the use of compressed air
  - iv) Unless after professional assessment permits pruning, roots in excess of 25mm Ø are to be retained in-situ by manually clearing around (with compressed air for example), wrapping with non-woven geotextile (e.g.Terram), covering with a void former e.g. split, rigid polythene piping.
  - v) Unless after professional assessment permits pruning, retention of roots 50mm Ø or more will be by the use of void-formers (see Appendix 5).
  - vi) Roots <25mm Ø will be pruned using sharp pruning tools ensuring that no splits or tears occur and that the pruning wound is made as small as possible. Roots will be pruned back to a side shoot where possible or to a suitable position.

# NOTE: THE APPOINTED ARBORICULTURAL SUPERVISOR IS TO BE CONSULTED BEFORE ANY WORK, EITHER SCHEDULED OR UNSCHEDULED, <u>IS CONSIDERED</u> WITHIN THE EXCLUSION ZONE OR ROOT PROTECTION AREAS OF ANY RETAINED TREE. FAILURE TO DO SO MAY LEAD TO ENFORCEMENT ACTION BY THE LPA.

- 3.5 In order to ensure that the tree protection measures are implemented effectively, a site monitoring exercise will be undertaken to confirm:
  - i) The efficacy and accuracy of the fencing and ground protection
  - ii) A root inspection and treatment exercise as necessary
  - iii) Maintenance of tree and ground protection



An example of a site record (tree protection) is provided at **Appendix 4**. In this case, the form will be used as confirmation that all practical precautions have been undertaken in accordance with this method statement.

- 3.6 A copy of this method statement is to be retained on site for the duration of the build process together with a scaled, colour copy of the Tree Protection Plan.
- 3.7 The details pertaining to tree protection as set out in this method statement, specifically include:
  - i) erection of tree protection barriers:
  - ii) installation of any ground and root protection
  - iii) lines of communication and incident reporting,

are to be explained to the Site Agent at the pre-commencement site meeting. It will be the responsibility of the Site Agent to ensure that all personnel working on site understand the tree protection measures and processes. A copy of this method statement is to be retained on site for the duration of the build process together with a scaled, colour copy of the Tree Protection Plan.

- 3.8 Key times for site supervision include:
  - 1. Completion of agreed/necessary tree works
  - 2. Erection of tree protection barriers and installation of root and ground protection
  - 3. Works within RPAs of retained trees
  - 4. Landscaping
- 3.9 Effective site monitoring will be undertaken from the outset of the project. The frequency of monitoring may well decrease following installation of all the tree protection measures. Below is a recommended programme of arboricultural supervision, which may be subject to change.
- 3.10 The process for recording the tree protection measures will involve:

i) Site Agent to contact Arboricultural Supervisor with a minimum of 5 days' notice of any site work commencement.

ii) Arboricultural Supervisor to monitor site to agree tree protection fencing

iii) When all tree protection is installed in accordance with the tree protection plan,

the Arboricultural Supervisor is to arrange with LPA tree officer and relevant contractors **the pre-commencement site meeting** in order to agree the tree protection and subsequent works within RPAs of retained trees and importantly the



lines of communication between the on-site contractors, the Arboricultural Supervisor and the LPA tree officer and incident reporting,

iv)Arboricultural Supervisor to record all site visits and distribute reports to LPA tree officer and contractors for their records

v)Subsequent to completion, Arboricultural Supervisor to sign-off and complete.

vi) Any incidents resulting in potential tree damage are to be reported in line with the 'Incident Reporting Flow Chart in **Appendix 4**.

### Table 4 Preliminary site supervision schedule

Stage	Action	Arboricultural Supervisor (AS) (Required – Y/N)	Notes				
1	Pre-commencement meeting*	Y	Site Agent(SA) and LPA tree officer, contractor to attend				
2	Tree works	Y	Following completion of tree works				
3	Installation of tree protection and ground protection	Y	PRIOR to ground/demolition works				
4	Initial manual dig exercise and any root treatment	Y	SA to advise AS prior to commencement				
5	Ground works and Construction phase	Y	AS to monitor tree protection at agreed and suitable intervals				
6	Remove tree protection fencing/ground protection	Ν	No tree protection to be removed without prior agreement with the AS				
7	Tree planting/landscaping	Y	Brief landscape company & sign off				

3.11 The frequency of tree protection monitoring depends upon the nature of the project. In this case, it will be appropriate for the SA to organise with the AS monitoring visits to be twice in the initial 28 days from commencement and thereafter once every 28 days for two months and then by agreement.



	Newse	0	Contact	Comment/
Interested Party	Name	Company/LPA	Number(s)	Responsibilities
Site Agent	ТВА			Day to day site management; co- ordination of timings; contact with project Arboriculturist
Main Contractor	ТВА			Legal and administrative running of the project; finance; appointment of and liaison with all project consultants
Arb. Supervisor	ТВА			Tree protection and management; dissemination of tree- related information
LPA Tree Officer	Mr C Ruddick	L B Richmond	020 8831 6356	Tree protection and enforcement
Site Engineers	ТВА			Technical advice and design
Architects	H Barker	Assael Architecture	020 7736 7744	Design
Landscape Design	Mr R Copeland	Gillespies Landscape Architects	020 7253 2929	All hard and soft landscape design

Table 5 Contact List (to be completed **PRIOR** to commencement)

TBA - to be advised

\*Pre-commencement means i) before any works including tree felling or pruning and ii) before any ground works or demolition commences and upon completion of the initial installation of the tree protection, including ground protection.

# 4.0 **Precautions during Landscape Work**

- 4.1 The following steps (both general and site specific), are advisable in relation to implementing any landscape works, which may have the potential to affect retained and or protected trees:
- 1. Advise arboricultural supervisor of intended time frame of landscape work in advance of commencement.
- 2. Re-locate existing tree protection fencing/ground protection to enable landscape work to proceed.
- 3. With bio-degradable spray paint or site pins with plastic tape, mark out the position of the relevant tree root protection areas (RPA) as per the tree protection plan.
- 4. Within the RPAs, avoid using any mechanical tools or vehicles (e.g. tracked or wheeled machinery).
- 5. Spread any mulch or top soil manually, with the use of wheel barrows and hand tools. It will be acceptable to use of the back actor of a tracked excavator to spread piled top soil or mulch into the RPAs of protected trees provided the bucket does not come in contact with the ground and that the power unit is positioned outside of the RPAs at all times.
- 6. Any planting pits are to be excavated manually within the RPAs of any retained trees.



- 7. Multiple passes within the RPAs along one route, pedestrian and with wheel barrows will require some ground protection to be installed prior to working. Ground protection can be scaffold boards over wood chip for example.
- 8. A record of the landscape working method is to be made and provided to the Council for their file.
- 9. Hard landscaping features will be constructed under supervision within the RPA of retained trees and will avoid, where possible, the re-grading of soil.

# 5.0 General site care (trees)

- 5.1 No fires will be lit on site.
- 5.2 No access will be permitted to within the fenced or otherwise protected areas (unless for site accommodation or Authorised agreement) at any stage during construction.
- 5.3 No materials, equipment or debris will be stored within the fenced areas unless agreed with the arboricultural supervisor.
- 5.4 Areas for mixing are to be located beyond RPAs of trees and contained to prevent leaching into the soil.
- 5.5 A copy of this report and the Tree Protection Plan is to remain on site at all times.



# 6.0 Summary and Conclusions

- 6.1 I have reviewed the tree stock and proposed development plans and it is clear that much of the current tree stock will be replaced as a necessity of the construction designs. However, the trees currently growing within and adjacent the site, are of low to poor quality with the exception of twelve individual trees from sixty-four recorded, which are of moderate quality and landscape contribution. There are no high-quality trees. All forty five trees included in TPO Area 2, of which 12 are of moderate quality, thirty are of low quality and three are of very poor quality and which should be removed irrespective of development.
- 6.2 An integral part of the proposal is to include the planting of one hundred and forty one interesting and diverse new trees, coupled with the protection and preservation of twenty-four individual trees and small tree groups. This in not only an increase in tree stock to that which currently exists this is an increased quantity to new trees to that of the previous development proposal.
- 6.3 This scheme complies with national, regional and local development plan policies, designed to protect and enhance the quality of the green infrastructure in the context of new development. This project increases the tree stock by approximately 110%, when accounting for both replaced and retained trees and increases the overall tree stock by ninety-nine individuals. Additional and improved soft landscaped areas of low level planting is to be included also.
- 6.4 Although the proposal requires the removal of protected trees, these trees are of moderate to poor quality and with little prospect of ever making a significant contribution to the local landscape, owing to the low-quality planting techniques adopted at that time. This development will be able include the installation of new trees using modern planting materials and techniques, which provide optimum conditions for proper and full tree development. As such, the scheme makes a positive impact and contribution to the local landscape.



Liability Limitation

This report has been prepared for the sole use and benefit of the Client. ACS Consulting shall not extend its liability to any third party. No part of this report is to be reproduced without authorisation from ACS Consulting (London).

Please note that all relevant planning approvals and approval to planning conditions must first have been issued by the relevant planning authority in order for this report to become effective. We strongly advise that you consult your planning advisors <u>before implementing any recommendations</u> set out in this report.

talut of

Hal Appleyard Date: 20<sup>th</sup> December 2022

# **APPENDIX 1**

ACS (Trees) Consulting Tree Management Consultants E:info@acstrees.co.uk

#### ACS(Trees)Consulting

#### E:info@acstrees.co.uk

Туре	Tree No.	English Name	Height	N	E	s	w	Ground Clearance	Age	Stem Diameter	Protection Radius	Growth Vitality	Structural Condition	B.S. Cat.	Sub Cat	Useful life	Observations 1	Observations 2
Т	1	Cherry, Flowering	7	2	2	2	2	2/N2	Young	120	1.4	Dead	Poor	U	1	<10	Dead	
т	2	Lime, Caucasian	6	2	2	2	2	1/E2.5	Young	150	1.8	Normal	Good	С	2	10-20	Landscape planting; in confined planting space	Epicormic shoots (basal only)
т	3	Lime, Caucasian	6	2	2	2	2	1/E2.5	Young	150	1.8	Normal	Good	С	2	10-20	Landscape planting; in confined planting space	
т	4	Cherry, Flowering	6	2	2	2	2	1.5/N1.5	Middle Aged	150	1.8	Normal	Good	С	1,2	20-40	Landscape planting for car park	Cankers (affecting amenity)
Т	5	Cherry, Flowering	6	2	2	2	2	1.5/N1.5	Middle Aged	100	1.2	Normal	Good	С	2	10-20	Landscape planting for car park	Resin bleeding
т	6	Cherry, Flowering	5	2	2	2	2	1.5/N1.5	Middle Aged	100	1.2	Poor	Fair	U	1	<10	Landscape planting for car park; weak tree	Dead top
т	7	Cherry, Flowering	6	2	2	2	2	1.5/N1.5	Middle Aged	150	1.8	Normal	Good	С	2	20-40	Landscape planting for car park	Broken & split branches
т	8	Lime, Caucasian	6	2	2	2	2	1/E2.5	Young	150	1.8	Normal	Good	С	2	10-20	Landscape planting; in confined planting space	Epicormic shoots (basal only)
Т	9	Cherry, Flowering	6	3	3	3	3	2/N2	Middle Aged	150	1.8	Moderate	Good	С	2	20-40	Landscape planting for car park	Ivy covered trunk and branches
Т	10	Cherry, Flowering	6	2	2	3	2	2/N2	Middle Aged	150	1.8	Dead	Poor	U	1	<10	Dead	
Т	11	Cherry, Flowering	6	3	3	3	3	2/N2	Middle Aged	120	1.4	Moderate	Good	С	2	20-40	Landscape planting for car park	Ivy covered trunk and branches
Т	12	Cherry, Flowering	6	3	3	3	3	2/N2	Middle Aged	150	1.8	Moderate	Good	С	2	20-40	Landscape planting for car park	Ivy covered trunk and branches
Т	13	Lime, Caucasian	5	2	2	2	2	2/N2	Young	110	1.3	Moderate	Fair	C	1	10-20	Bark wounds (decay entry point)	Landscape planting for car park
Т	14	Lime, Caucasian	5	2	2	2	2	2N2	Young	110	1.3	Moderate	Fair	C	1	10-20	Leaning (slightly) West	Landscape planting for car park
Т	15	Lime, Caucasian	8	2	2	2	2	2/N2	Young	150	1.8	Normal	Good	В	1,2	20-40	Landscape planting for car park	Constrained growing space (roots)
Т	16	Lime, Caucasian	5	2	2	2	2	2/N2	Young	110	1.3	Moderate	Fair	C	2	10-20	Bark wounds (decay entry point)	Landscape planting for car park
Т	17	Lime, Caucasian	5	2	2	2	2	2/N2	Young	130	1.6	Moderate	Fair	C	2	10-20	A tree with insignificant defects	Landscape planting for car park
Т	18	Lime, Caucasian	5	2	2	2	2	2/N2	Young	120	1.4	Moderate	Fair	C	2	10-20	A tree with insignificant defects	Landscape planting for car park
т	19	Cherry, Flowering	8	3	4	5	5	2/N2	Middle Aged	310	3.7	Normal	Good	В	1,2	20-40	Landscape planting for car park	Road-side tree with dense canopy
т	20	Cherry, Flowering	8	3	3	2	3	2/N2	Middle Aged	120	1.4	Moderate	Fair	С	1,2	10-20	Resin bleeding; stressed appearance	Road-side tree
Т	21	Cherry, Flowering	7	3	3	3	3	2/N2	Middle Aged	170	2.0	Moderate	Good	С	2	20-40	Ivy covered trunk and branches	Dense canopy; resin bleeding; stressed
т	22	Cherry, Flowering	7	3	3	3	3	2/N2	Middle Aged	170	2.0	Moderate	Good	С	1,2	20-40	Road-side tree by pedestrian 'desire line'	Dense canopy; resin bleeding; stressed
т	23	Cherry, Flowering	7	3	3	3	3	2/N2	Middle Aged	120	1.4	Moderate	Good	С	2	20-40	Road-side tree	Dense canopy
т	24	Cherry, Flowering	6	3	3	3	3	1.5/N2	Middle Aged	180	2.2	Normal	Good	В	1,2	20-40	Leaning (slightly) east	Dense canopy
Т	25	Lime, Caucasian	7	2	2	2	2	2/N2	Young	180	2.2	Normal	Good	C	1,2	10-20	Dead ivy throughout	Landscape planting for car park
Т	26	Lime, Caucasian	8	2	2	2	2	2/N4	Young	200	2.4	Normal	Good	В	1,2	20-40	A tree with insignificant defects	Landscape planting for car park
Т	27	Lime, Caucasian	8	2	2	2	2	2/N2	Young	150	1.8	Normal	Good	С	2	10-20	Dead ivy throughout	Landscape planting for car park
т	28	Cherry, Flowering	7	3	3	3	3	2/N2	Middle Aged	280	3.4	Normal	Good	В	2	20-40	Deadwood (small diameter)	Ivy covered trunk and branches

#### ACS(Trees)Consulting

#### E:info@acstrees.co.uk Date: 08.08.22

Juic. C	- 8.08.2		1									- ··						
Туре	Tree No.	English Name	Height	N	E	S	w	Ground Clearance	Age	Stem Diameter	Protection Radius	Growth Vitality	Structural Condition	B.S. Cat.	Sub Cat	Useful life	Observations 1	Observations 2
Т	29	Cherry, Flowering	7	3	3	3	3	2/N2	Middle Aged	250	3.0	Normal	Good	С	2	10-20	Landscape planting for car park	Subordinate tree
Т	30	Lime, Caucasian	8	3	3	3	3	3/N2	Middle Aged	280	3.4	Normal	Good	с	1,2	10-20	Ivy covered trunk and branches	Landscape planting for car park
Т	31	Lime, Caucasian	5	2	2	2	2	1.5/N15	Young	150	1.8	Normal	Good	С	2	10-20	Subordinate tree	Ivy covered trunk and branches
Т	32	Lime, Caucasian	5	2	2	2	2	2/N2	Young	140	1.7	Moderate	Good	С	2	10-20	Subordinate tree	Landscape planting for car park
Т	33	Lime, Caucasian	5	2	2	2	2	2/N2	Young	140	1.7	Moderate	Good	C	2	10-20	Subordinate tree	Landscape planting for car park
Т	34	Lime, Caucasian	5	2	2	2	2	2/N2	Young	140	1.7	Moderate	Good	C	2	10-20	Subordinate tree	Landscape planting for car park
т	35	Lime, Caucasian	8	3	3	3	3	2/N2	Middle Aged	230	2.8	Normal	Good	В	1,2	20-40	Landscape planting for car park	Even form
Т	36	Lime, Caucasian	7	4	4	3	4	2/N2	Young	170	2.0	Normal	Good	С	2	20-40	Landscape planting for car park	Unremarkable tree with some defects
т	37	Lime, Caucasian	5	2	2	2	2	2/N2	Young	120	1.4	Normal	Good	С	2	20-40	Landscape planting for car park	Unremarkable tree with some defects
т	38	Lime, Caucasian	6	2	2	2	2	2.5/S25	Young	130	1.6	Normal	Good	В	2	20-40	Landscape planting for car park	Unremarkable tree with minor defects
т	39	Lime, Caucasian	5	2	2	2	2	2/N2	Young	120	1.4	Normal	Good	С	2	20-40	Landscape planting for car park	Unremarkable tree with some defects
Т	40	Lime, Caucasian	5	2	2	2	2	2/N2	Young	120	1.4	Normal	Good	С	2	20-40	Landscape planting for car park	Unremarkable tree with some defects
т	40.3	Willow, Goat	6	3	3	3	3	2/E2	Young	100	1.2	Normal	Fair	С	1,2	10-20	Boundary screen tree; shrubby	Self sown; multi-stemmed, against fence
Т	40.4	Cherry, Flowering	5	3	3	3	3	2/N2	Middle Aged	120	1.4	Moderate	Fair	С	2	10-20	Ivy smothered	Landscape planting for car park
Т	41	Birch, Silver	9	3	3	3	3	3/W4	Middle Aged	150e	1.8	Normal	Good	с	1,2	10-20	Off-site tree in railway land	Ivy covered trunk and branches
Т	42	Birch, Silver	11	4	3	2	1	2/N3	Middle Aged	200e	2.4	Normal	Good	С	1,2	10-20	Off-site tree in railway land	Boundary self-set tree
т	43	Birch, Silver	11	4	4	2	3	4/W4	Middle Aged	250e	3.0	Normal	Good	В	1,2	20-40	Off-site tree in railway land	Boundary self-set tree
Т		Maple, Norway	9	4	3	2	1	5/N5	Young	180	2.2	Normal	Good	C	1,2	20-40	Off-site tree in railway land	Self sown
G		Sycamore saplings	5	1	1	1	1	1.5/N15	Young	100	1.2	Normal	Good	С	1	10-20	Off-site tree/sapling group	Wrong location (best removed)
Т		Sycamore	9	3	3	3	3	2/N2	Young	150e	1.8	Normal	Good	С	1,2	20-40	Off-site tree in railway land	Ivy covered trunk and branches
Т		Sycamore	9	3	3	3	3	2/N2	Young	150e	1.8	Normal	Good	С	2	20-40	Off-site tree in railway land	Ivy covered trunk and branches
Т		Sycamore	8	2	2	2	2	2/N2	Young	150e	1.8	Normal	Good	C	1,2	20-40	Off-site tree in railway land	Self sown
Т		Sycamore	8	2	2	2	2	2/N2	Young	150e	1.8	Normal	Good	С	2	20-40	Off-site tree in railway land	Self sown
Т	50	Sycamore	8	2	2	2	2	2/N2	Young	150e	1.8	Normal	Good	С	2	20-40	Off-site tree in railway land	Self sown
Т		Sycamore	8	2	2	2	2	2/N2	Young	150e	1.8	Normal	Good	С	2	20-40	Off-site tree in railway land	Self sown; stems rubbing on wire fence, weakness
Т	52	Sycamore	8	2	2	2	2	2/N2	Young	150e	1.8	Dead	Poor	U	1	<10	Off-site tree in railway land	Dead
Т	53	Cherry, Flowering	7	3	3	3	3	1.5/W2.5	Middle Aged	280	3.4	Normal	Good	В	1,2	20-40	Reduced in past with vigorous re- growth	Dense canopy
Т	54	Cherry, Flowering	7	3	3	3	3	1.5/W2.5	Middle Aged	280	3.4	Normal	Good	В	2	20-40	Reduced in past with vigorous re- growth	Dense canopy
Т		Sycamore	8	2	2	2	2	1/S1	Young	120	1.4	Normal	Good	С	1	20-40	Off-site tree in railway land	Self sown
Т		Ash, Common	8	4	4	4	4	3/W2	Young	240	2.9	Normal	Good	С	1,2	20-40	Off-site tree in railway land	Self sown; multi-stem
Т	57	Ash, Common	8	4	4	4	4	4/S2	Young	230	2.8	Normal	Good	С	1,2	20-40	Off-site tree in railway land	Self sown; multi-stem

ACS(Trees)Consulting E:info@acstrees.co.uk

Date: 08.08.22

Type	Tree	English Name	Height	N	F	s	w	Ground	Age	Stem	Protection	Growth	Structural	B.S.	Sub Cat	Useful life	Observations 1	Observations 2
Туре	No.	Linglish Name	meight	IN	-	3	~~	Clearance	Age	Diameter	Radius	Vitality	Condition	Cat.	Sub Cat	Oserurine	Observations 1	
т	58	Cherry, Flowering	6	4	4	4	4	1.5/E2	Middle Aged	250	3.0	Normal	Good	С	1,2	20-40	Squat form; secluded tree	One of a group
т	59	Cherry, Flowering	6	4	4	4	4	1.5/E2	Middle Aged	250	3.0	Normal	Good	С	1,2	20-40	Squat form; secluded tree	One of a group
G	60	Hawthorn group	4	2	2	2	2	1.5/N1.5	Young	100	1.2	Normal	Good	С	1,2	20-40	Scrubby mixture of planted and self sown trees	

**BRITISH STANDARD** 

Permission to reproduce extracts from British Standards is granted by the British Standards Institution (BSI). No other use of this material is permitted. British Standards can be obtained in PDF or hard copy formats from the BSI online shop: http://shop.bsigroup.com or by contacting BSI Customer Services for hard copies only: Tel: +44 (0)20 8996 9001, Email: cservices@bsigroup.com.

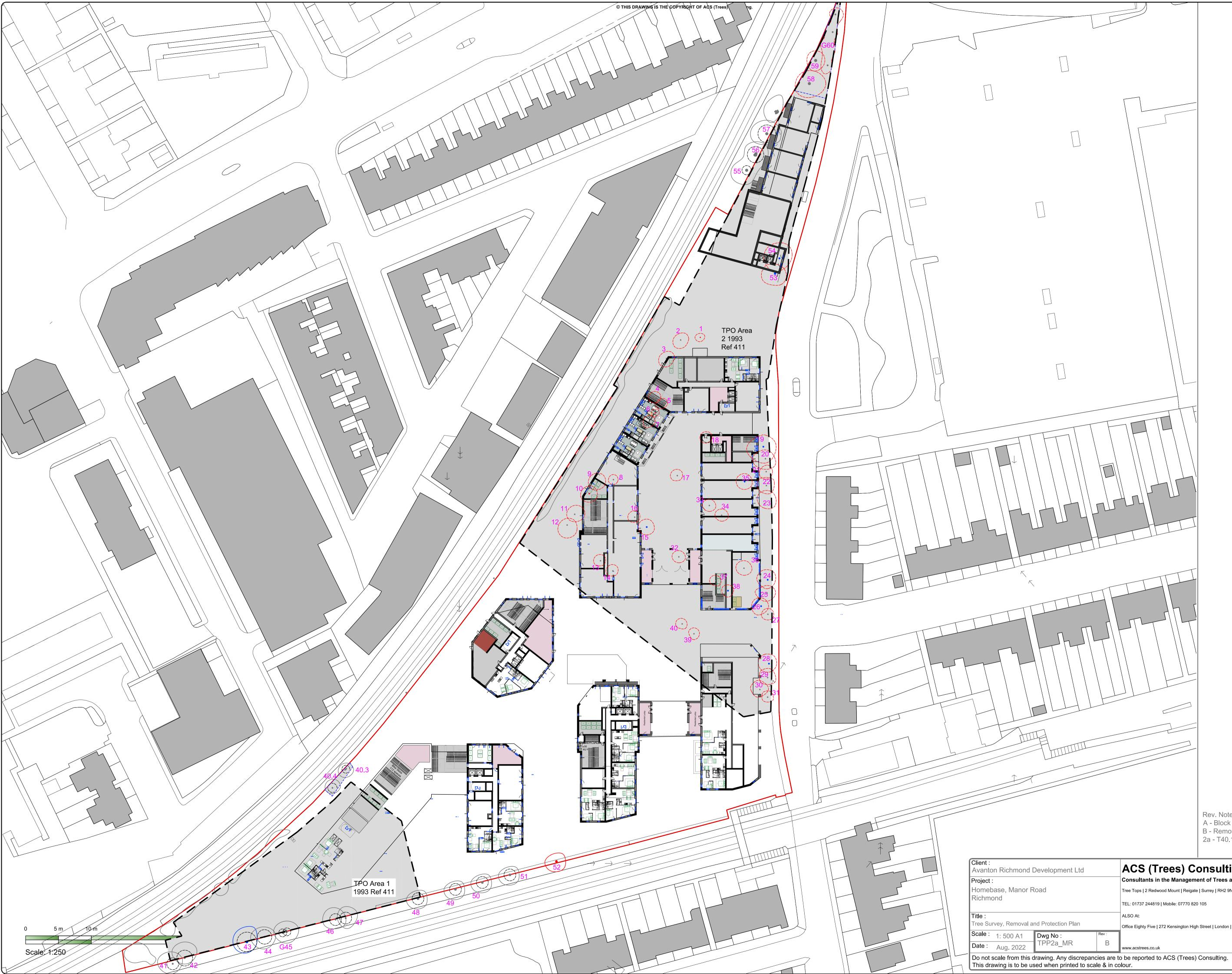
Table 1Cascade chart for tree quality assessment

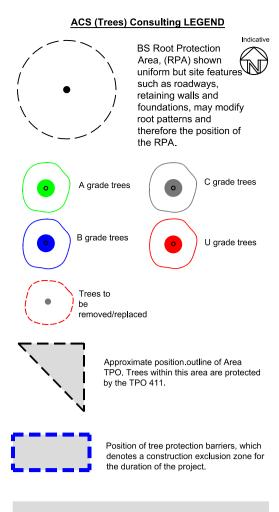
Category and definition	Criteria (including subcategories where appropriate)				
Trees unsuitable for retention	(see Note)				
Category U	• Trees that have a serious, irremediable, structural defect, such that their early loss is expected due to collapse,				
Those in such a condition that they cannot realistically be retained as living trees in the context of the current land use for longer than 10 years	including those that will become unviable after removal of other category U trees (e.g. where, for whatever reason, the loss of companion shelter cannot be mitigated by pruning)				
	<ul> <li>Trees that are dead or are showing signs of significant, immediate, and irreversible overall decline</li> </ul>				
	<ul> <li>Trees infected with pathogens of significance to the health and/or safety of other trees nearby, or very low quality trees suppressing adjacent trees of better quality</li> </ul>				
	NOTE Category U trees can have existing or potential conservation value which it might be desirable to preserve; see <b>4.5.7</b> .				
	1 Mainly arboricultural qualities	2 Mainly landscape qualities	3 Mainly cultural values, including conservation		
Trees to be considered for rete	ention				
Category A	Trees that are particularly good	Trees, groups or woodlands of particular	Trees, groups or woodlands	See Table 2	
Trees of high quality with an estimated remaining life expectancy of at least 40 years	examples of their species, especially if rare or unusual; or those that are essential components of groups or formal or semi-formal arboricultural features (e.g. the dominant and/or principal trees within an avenue)	visual importance as arboricultural and/or landscape features	of significant conservation, historical, commemorative or other value (e.g. veteran trees or wood-pasture)		
Category B	Trees that might be included in	Trees present in numbers, usually growing	Trees with material	See Table 2	
Trees of moderate quality with an estimated remaining life expectancy of at least 20 years	category A, but are downgraded because of impaired condition (e.g. presence of significant though remediable defects, including unsympathetic past management and storm damage), such that they are unlikely to be suitable for retention for beyond 40 years; or trees lacking the special quality necessary to merit the category A designation	as groups or woodlands, such that they attract a higher collective rating than they might as individuals; or trees occurring as collectives but situated so as to make little visual contribution to the wider locality	conservation or other cultural value		
Category C	Unremarkable trees of very limited	Trees present in groups or woodlands, but	Trees with no material	See Table 2	
<b>Trees of low quality</b> with an estimated remaining life expectancy of at least 10 years, or young trees with a stem diameter below 150 mm	merit or such impaired condition that they do not qualify in higher categories	without this conferring on them significantly greater collective landscape value; and/or trees offering low or only temporary/transient landscape benefits	conservation or other cultural value		

BS 5837:2012

# **APPENDIX 2**

ACS (Trees) Consulting Tree Management Consultants E:info@acstrees.co.uk





# Tree Management Methods to be adopted on site.

- 1. Undertake pre-commencement site meeting to agree tree protection methods and timings.
- 2. Carry out any agreed tree work (check for authority before beginning)
- 3. Install all tree protection (see Appendix 3).
- 4. Undertake the demolition work and ground
- works. 5. Construction phase.
- 6. Remove tree protection and carry out
- landscaping.

Rev. Notes: A - Block E amendments B - Removal of T59-G60 2a - T40.1 & T40.2 removed

evelopment Ltd		ACS (Trees) Consulting Consultants in the Management of Trees and Woodlands	
ad		Tree Tops   2 Redwood Mount   Reigate   Surrey   RH2 9NB	ACS (TREES)
Protection Plan		ALSO At:	Consulting
Dwg No : TPP2a_MR	Rev : B	Office Eighty Five   272 Kensington High Street   London   W8 6ND	Urban & rural tree management
awing. Any discrep	ancies are	to be reported to ACS (Trees) Consulting.	

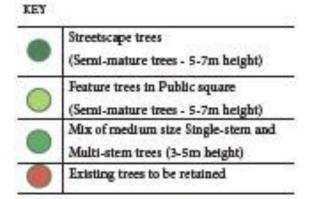
#### Tree Planting Strategy 1.34

Tree planting across the site relates closely to the character areas described above. Tree species will be selected from the recommended palette to suit the purpose and situation within each location and to achieve the desired effect.

Street trees will comply with Local Authority recommendations. Central courtyard tree layout is based on an informal scattered rhythm of feature trees weaving through the space and supported by a secondary range of planting to the edges, containing the visual extent of this area.

Screen planting trees have been used to augment retained existing trees and hedge vegetation along the rail corridors and to create a visual buffer to the edges of the development.

Courtyards contain a range of colourful deciduous trees to add feature and colour to the landscape and to shade and frame use areas.















Amalanchier lamarchi

Acer ginnels

Mailes energet

10

# **APPENDIX 3**

ACS (Trees) Consulting Tree Management Consultants E:info@acstrees.co.uk

# **Tree Protection Fencing**

Specifications (specifically identified by outline box)

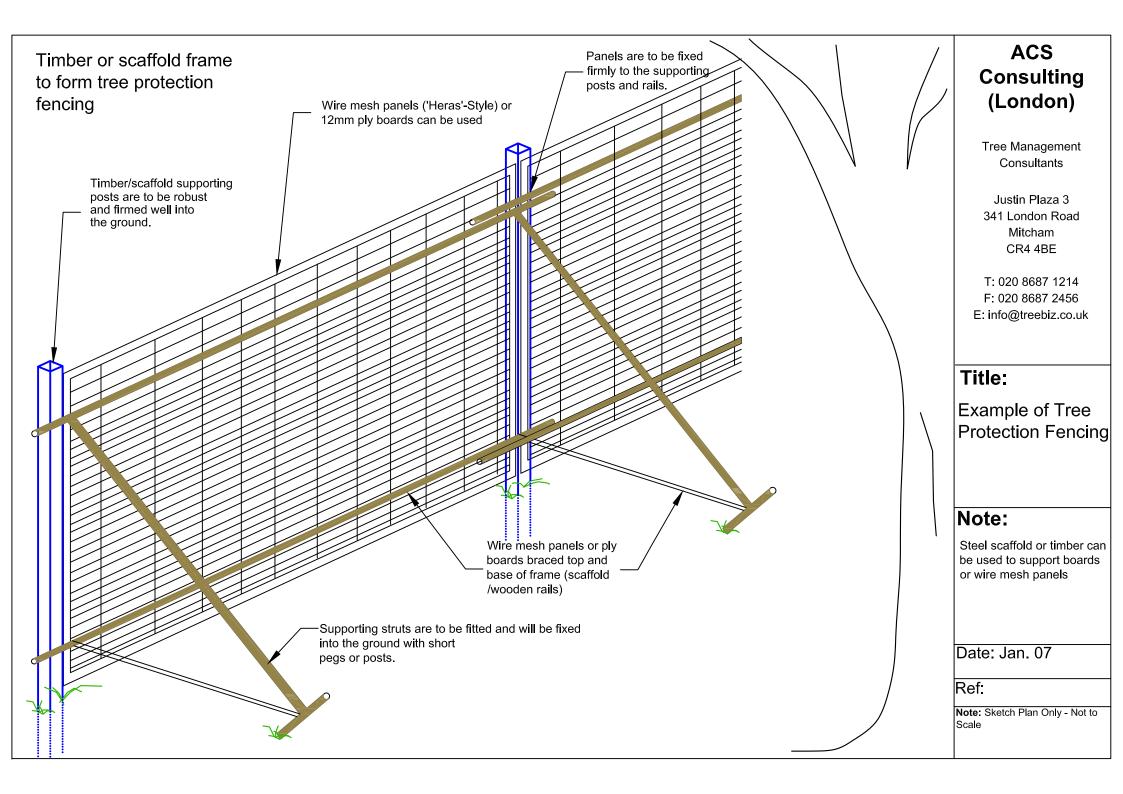
# 2.4m Hoarding

3.0m 100 X 100mm square wooden posts
3 X 38 X 87mm wooden rails affixed to posts
2.4m X 1200 outside grade ply panels (12mm) affixed to rails.
50 X 100mm angled supporting struts affixed internally (quantity as required).

(Supporting posts fixed into position using concrete. All post holes to be hand excavated. Post holes to be no larger than 300 X 300mm.)

# Heras Fencing

Heras fencing describes the 2.4m galvanised steel mesh panelled fencing normally supplied with pre-cast concrete bases. **Bases are to be replaced with a fixed frame to which panels are clamped/ firmly fixed.** For extra stability, scaffold poles/4x4 wooden posts are to be firmed into the ground as supporting posts and supporting struts are to be attached at a 45 degree angle on the 'tree-side' of the fencing and fixed into the ground. Supporting posts will be braced at the top and base for added support.





# **Tree Protection Fencing**



Scaffold Framework supporting 'Heras' type panels with signs attached.

Wooden Framework with 'Heras' type panels attached.



©ACS Consulting (London) Tree Management Consultants T: 020 8687 1214 www.treebiz.co.uk



#### Example of Tree Protection Box Frame

# Designed to provide immediate protection from impacts and damage to the trunk and root crown.





# Specification:

Uprights x 4, min. 100 X 100 treated wood Batons top, middle and base min. 25mm x 75mm 45° angled batons to and base for rigidity 25mm x 75mm Fix 12mm OSB sheeting to framework Affix 'Tree Protection' signage.



# Fig. 1 Ground protection – hoarding over sharp sand and wood chip



Installing heavy-duty OSB boarding over a depth (min. 50mm) of sharp sand and/or wood chip between the tree protection fencing and the foundation line of new development is effective in protecting roots, which grow in the soil beyond the position of the fencing.



# Fig.2 Side-butting scaffold boards and covered and fixed with 20mm OSB boarding



# Ground Protection using heavy-duty ground plates.



Effective use of X Trackpanel for site access.

# Suitable for

- Heavy Duty Roadway
- Medium Duty Roadway
- Light Duty Roadway
- Walkway
- Eve Install

# Specification

- Width: 3m
- Length: 2.5m
- Height: 50mm
- Weight: 254kg
- 1. Lay min. 75m depth of sharp

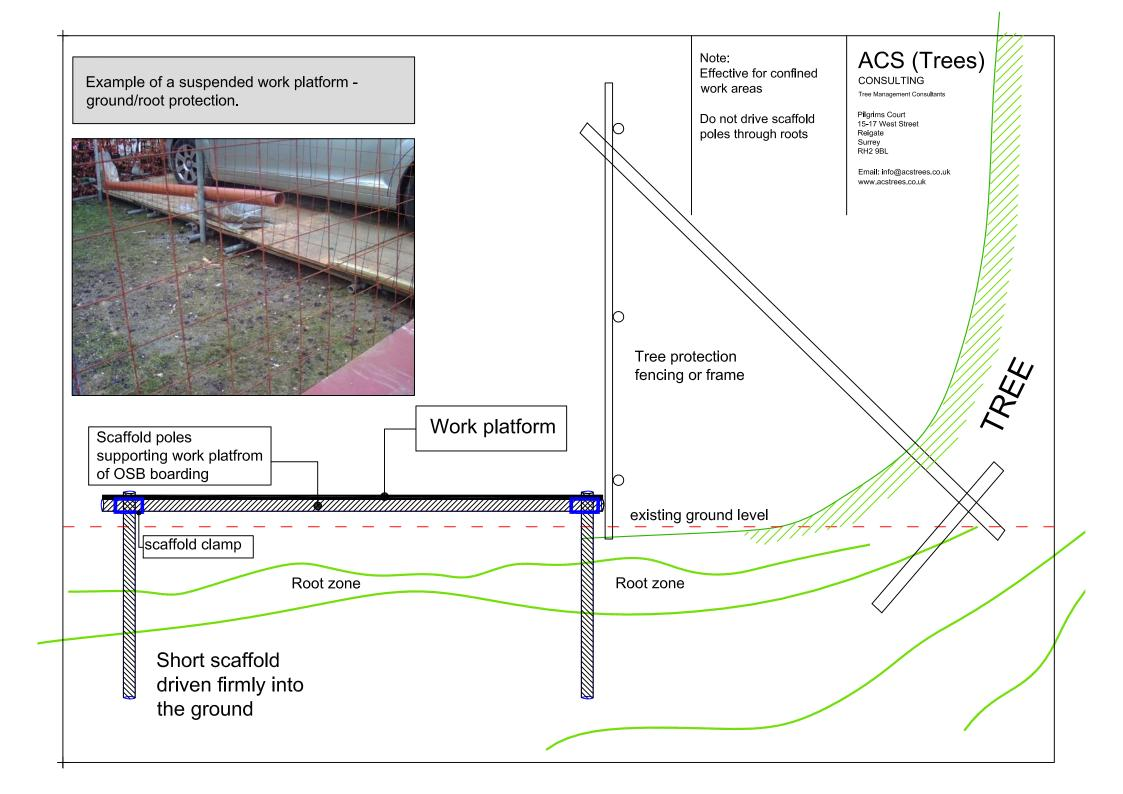
sand/wood chip over identified ground area

- 2. Lay 15mm aluminium road plates over sand/wood chip
- 3. Fix ground protection cover into place with road pins or similar
- 4. Erect protection fence as per BS grade.
- 5. Monitor condition and efficacy and maintain as appropriate.
- 6. Remove ground protection upon completion/landscaping only.

(Courtesy of Eve Trackway UK – Tel: 08700 767676)

Robust aluminum, interlocking plates deflect heavy loads and prevent soil compaction beneath.





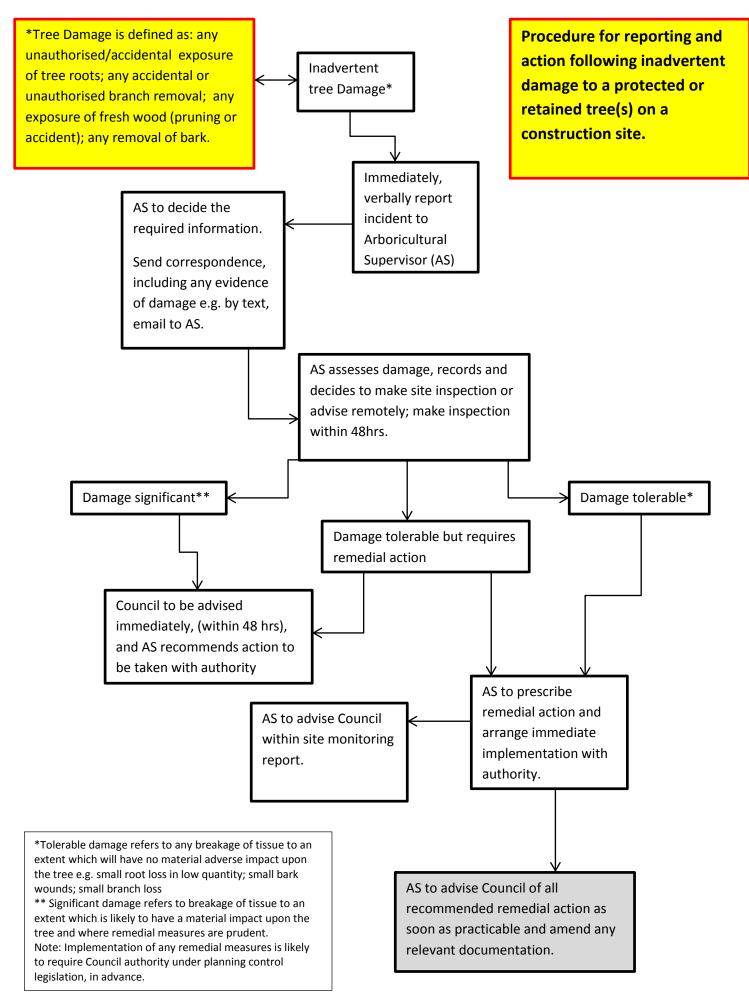
# **APPENDIX 4**

ACS (Trees) Consulting Tree Management Consultants E:info@acstrees.co.uk

ACS (Trees) Cons T: 020 8687 1214	Arboricultural Site	e Sup	ervision Pag	
Site:	Project Site Address/Name			CONSULTING
Inspected By:	Arboricultural Supervisor (AS)			
Client:	Client	Date	of Inspection:	24/02/2017
Site Agent:	Site Agent's Name (SA)	Time	e of Inspection:	8:15:00
_				
	tive Fencing	_		
·	in correct location			
Comments/Act Ground protection	on - temporary concrete and existing	paving		
Agreed Construction Exclusion Zone				
No debris within	construction exclusion zone			
Comments/Acti	on		Robust hoarding a concrete ground p	
Amendments	to Documentation Required			
No amendments	•			
Comments/Act	ion		Marine .	
Remedial Works				
			Tree protection Ho protection over sha	parding and ground arp sand.
General Com	ments			
<ol> <li>Tree protection</li> <li>Position of site</li> <li>Temporary content</li> </ol>	on in position and effective e huts used as tree protection for T7 oncrete used for ground protection fo e tree and ground protection effective	r T10	osition	

4. Hoarding style tree and ground protection effective and in position

Next Inspection April 2017



#### ©Jan. 2017 ACS (Trees) Consulting

ACS (Trees) Consulting | Head: Pilgrims Court, 15-17 West Street, Reigate, Surrey RH2 9BL | Tel: 01737 249351 Also at: Office Eighty Five, 272 Kensington High Street, London W8 6ND | Tel: 0208 687 1214 E: <u>hal@acstrees.co.uk</u> | Partners: H.Appleyard and A. Appleyard