



Sources of information

# **SQUIRE & PARTNERS**

3DView-{3D-kh}.dwg Received 04/01/18

## **APR SERVICES**

Topographical Survey.pdf Received 22/09/16

### CLOUD 10

Stag Brewery East end 15-09-16.dwg 11263\_Stag Brewery\_MASTER.dwg Stag Brewery West end 22-09-16 Pt1. dwg Stag Brewery West end 23-09-16.dwg The Ship PH.dwg Jolly Gardeners.dwg Received 11/10/16

## EB7 Ltd

Site Photographs Ordnance Survey

Project The Stag Brewery SW14 7ET London

Jolly Gardeners
Window Map

Drawn AA Checked -
Date 29/01/2018 Rel no. 07

Drawing no.







Sources of information

## **SQUIRE & PARTNERS**

3DView-{3D-kh}.dwg Received 04/01/18

## **APR SERVICES**

Topographical Survey.pdf Received 22/09/16

### CLOUD 10

Stag Brewery East end 15-09-16.dwg 11263\_Stag Brewery\_MASTER.dwg Stag Brewery West end 22-09-16 Pt1. dwg Stag Brewery West end 23-09-16.dwg The Ship PH.dwg Jolly Gardeners.dwg Received 11/10/16

## EB7 Ltd

Site Photographs Ordnance Survey

Project The Stag Brewery SW14 7ET London

The Tapestry
Window Map

Drawn AA Checked -
Date 29/01/2018 Rel no. 07

Drawing no.







Sources of information

## **SQUIRE & PARTNERS**

3DView-{3D-kh}.dwg Received 04/01/18

### APR SERVICES

Topographical Survey.pdf Received 22/09/16

### CLOUD 10

Stag Brewery East end 15-09-16.dwg 11263\_Stag Brewery\_MASTER.dwg Stag Brewery West end 22-09-16 Pt1. dwg Stag Brewery West end 23-09-16.dwg The Ship PH.dwg Jolly Gardeners.dwg Received 11/10/16

## EB7 Ltd

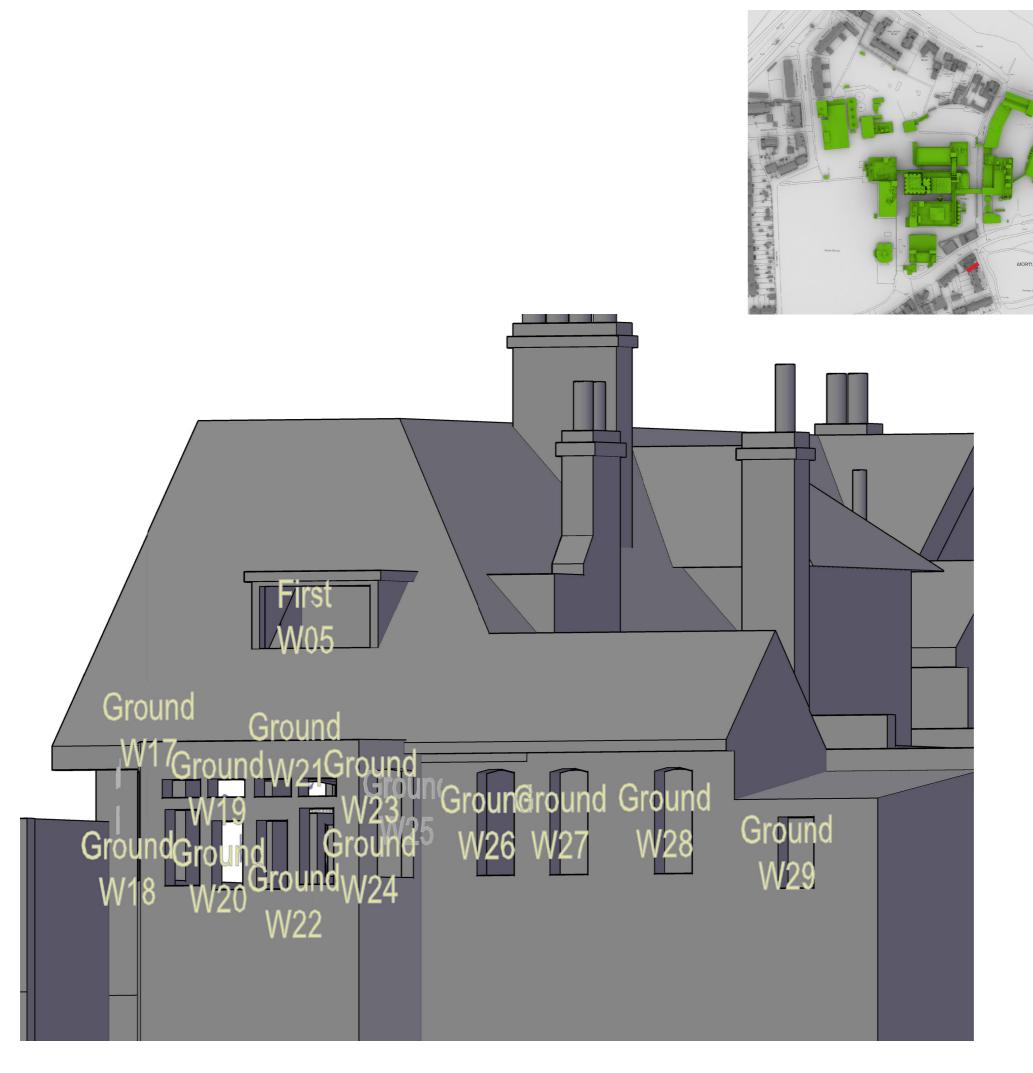
Site Photographs Ordnance Survey

Project The Stag Brewery SW14 7ET London

The Tapestry
Window Map

Drawn AA Checked -
Date 29/01/2018 Rel no. 07

Drawing no.





Sources of information

## **SQUIRE & PARTNERS**

3DView-{3D-kh}.dwg Received 04/01/18

## **APR SERVICES**

Topographical Survey.pdf Received 22/09/16

### CLOUD 10

Stag Brewery East end 15-09-16.dwg 11263\_Stag Brewery\_MASTER.dwg Stag Brewery West end 22-09-16 Pt1. dwg Stag Brewery West end 23-09-16.dwg The Ship PH.dwg Jolly Gardeners.dwg Received 11/10/16

### EB7 Ltd

Site Photographs Ordnance Survey

Project The Stag Brewery SW14 7ET London

The Tapestry
Window Map

Drawn AA Checked -
Date 29/01/2018 Rel no. 07

Drawing no.





Sources of information

# **SQUIRE & PARTNERS**

3DView-{3D-kh}.dwg Received 04/01/18

## **APR SERVICES**

Topographical Survey.pdf Received 22/09/16

## CLOUD 10

Stag Brewery East end 15-09-16.dwg 11263\_Stag Brewery\_MASTER.dwg Stag Brewery West end 22-09-16 Pt1. dwg Stag Brewery West end 23-09-16.dwg The Ship PH.dwg Jolly Gardeners.dwg Received 11/10/16

## EB7 Ltd

Site Photographs Ordnance Survey

Project The Stag Brewery SW14 7ET London

1-10 Cromwell Place Window Map

Drawn AA Checked -Date 29/01/2018 Rel no. 07

Drawing no.





Sources of information

### **SQUIRE & PARTNERS**

3DView-{3D-kh}.dwg Received 04/01/18

#### **APR SERVICES**

Topographical Survey.pdf Received 22/09/16

#### CLOUD 10

Stag Brewery East end 15-09-16.dwg 11263\_Stag Brewery\_MASTER.dwg Stag Brewery West end 22-09-16 Pt1. dwg Stag Brewery West end 23-09-16.dwg The Ship PH.dwg Jolly Gardeners.dwg Received 11/10/16

#### EB7 Ltd

Site Photographs Ordnance Survey

Project The Stag Brewery SW14 7ET London

1-10 Cromwell Place Window Map

Drawn AA Checked -
Date 29/01/2018 Rel no. 07

Drawing no.







Sources of information

### **SQUIRE & PARTNERS**

3DView-{3D-kh}.dwg Received 04/01/18

#### **APR SERVICES**

Topographical Survey.pdf Received 22/09/16

#### CLOUD 10

Stag Brewery East end 15-09-16.dwg 11263\_Stag Brewery\_MASTER.dwg Stag Brewery West end 22-09-16 Pt1. dwg Stag Brewery West end 23-09-16.dwg The Ship PH.dwg Jolly Gardeners.dwg Received 11/10/16

### EB7 Ltd

Site Photographs Ordnance Survey

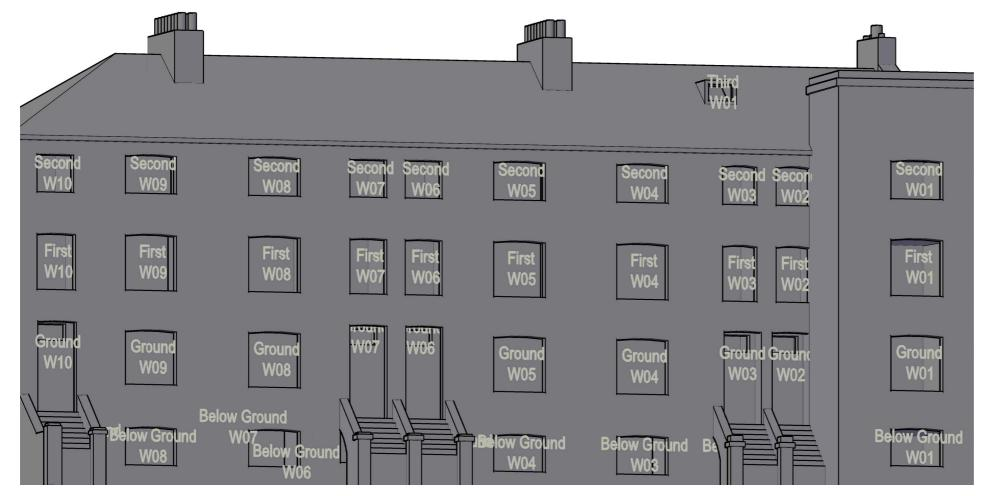
Project The Stag Brewery SW14 7ET London

> 1-10 Cromwell Place Window Map

Drawn AA Checked -
Date 29/01/2018 Rel no. 07

Drawing no.







Sources of information

### **SQUIRE & PARTNERS**

3DView-{3D-kh}.dwg Received 04/01/18

#### **APR SERVICES**

Topographical Survey.pdf Received 22/09/16

#### CLOUD 10

Stag Brewery East end 15-09-16.dwg 11263\_Stag Brewery\_MASTER.dwg Stag Brewery West end 22-09-16 Pt1. dwg Stag Brewery West end 23-09-16.dwg The Ship PH.dwg Jolly Gardeners.dwg Received 11/10/16

### EB7 Ltd

Site Photographs Ordnance Survey

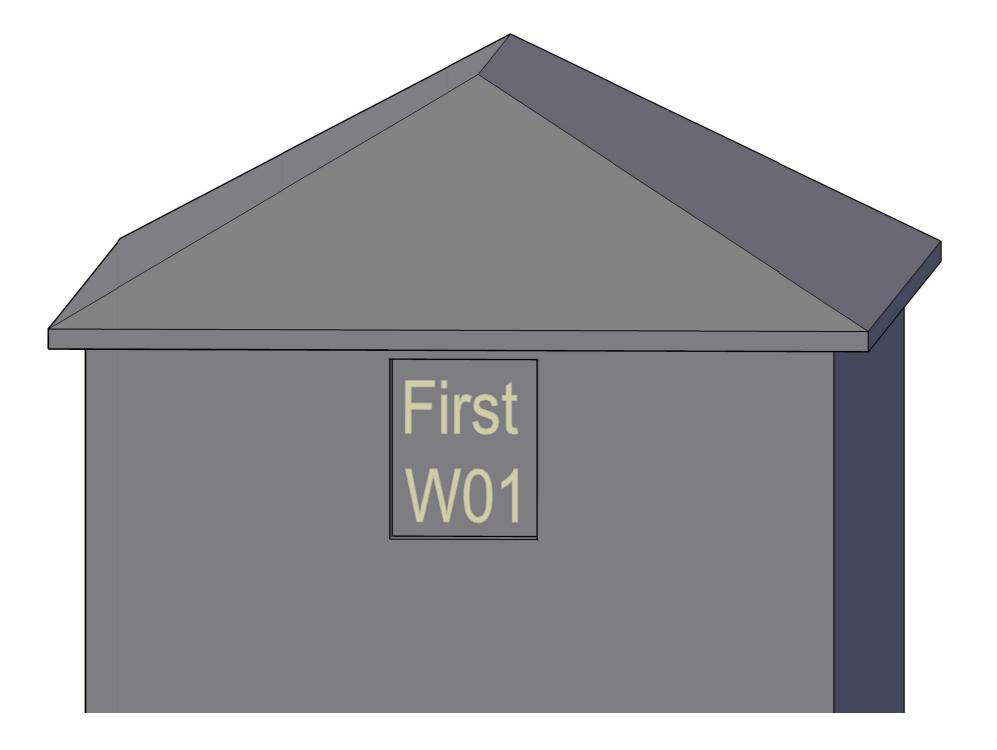
Project The Stag Brewery SW14 7ET London

1-10 Cromwell Place Window Map

Drawn AA Checked -Date 29/01/2018 Rel no. 07

Drawing no.







Sources of information

# **SQUIRE & PARTNERS**

3DView-{3D-kh}.dwg Received 04/01/18

## **APR SERVICES**

Topographical Survey.pdf Received 22/09/16

### CLOUD 10

Stag Brewery East end 15-09-16.dwg 11263\_Stag Brewery\_MASTER.dwg Stag Brewery West end 22-09-16 Pt1. dwg Stag Brewery West end 23-09-16.dwg The Ship PH.dwg Jolly Gardeners.dwg Received 11/10/16

## EB7 Ltd

Site Photographs Ordnance Survey

Project The Stag Brewery SW14 7ET London

22 Cromwell Place Window Map

Drawn AA Checked -
Date 29/01/2018 Rel no. 07

Drawing no.







Sources of information

## **SQUIRE & PARTNERS**

3DView-{3D-kh}.dwg Received 04/01/18

## **APR SERVICES**

Topographical Survey.pdf Received 22/09/16

### CLOUD 10

Stag Brewery East end 15-09-16.dwg 11263\_Stag Brewery\_MASTER.dwg Stag Brewery West end 22-09-16 Pt1. dwg Stag Brewery West end 23-09-16.dwg The Ship PH.dwg Jolly Gardeners.dwg Received 11/10/16

## EB7 Ltd

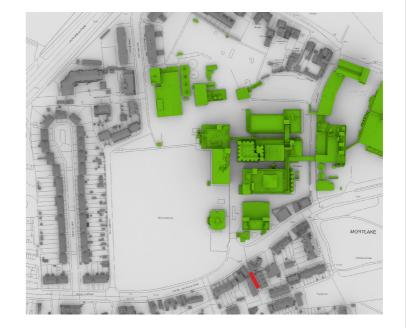
Site Photographs Ordnance Survey

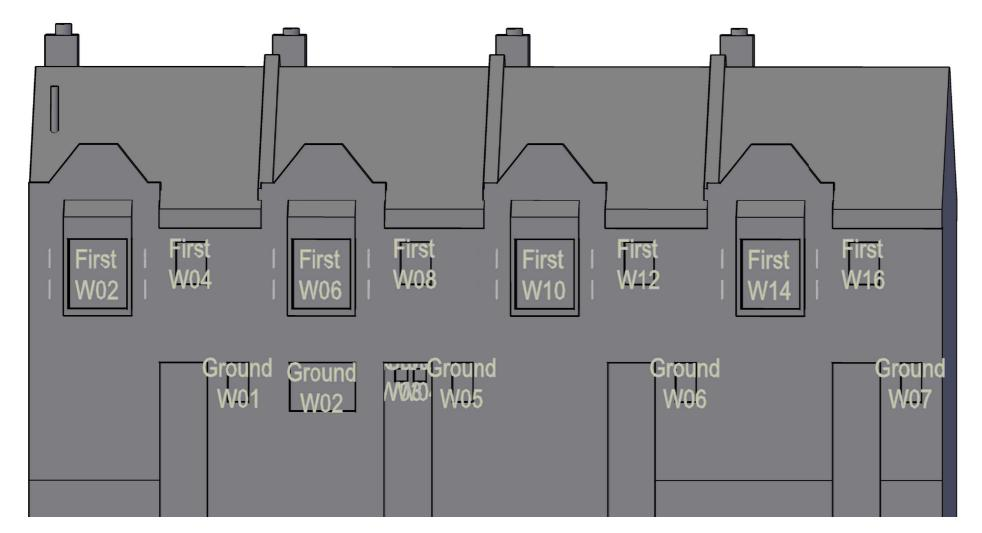
Project The Stag Brewery SW14 7ET London

Title 3-9 Waldeck Road Window Map

Drawn AA Checked -
Date 29/01/2018 Rel no. 07

Drawing no.







Sources of information

## **SQUIRE & PARTNERS**

3DView-{3D-kh}.dwg Received 04/01/18

# APR SERVICES

Topographical Survey.pdf Received 22/09/16

### CLOUD 10

Stag Brewery East end 15-09-16.dwg 11263\_Stag Brewery\_MASTER.dwg Stag Brewery West end 22-09-16 Pt1. dwg Stag Brewery West end 23-09-16.dwg The Ship PH.dwg Jolly Gardeners.dwg Received 11/10/16

## EB7 Ltd

Site Photographs Ordnance Survey

Project The Stag Brewery SW14 7ET London

3-9 Waldeck Road Window Map

Drawn AA Checked -
Date 29/01/2018 Rel no. 07

Drawing no.







Sources of information

# **SQUIRE & PARTNERS**

3DView-{3D-kh}.dwg Received 04/01/18

## **APR SERVICES**

Topographical Survey.pdf Received 22/09/16

### CLOUD 10

Stag Brewery East end 15-09-16.dwg 11263\_Stag Brewery\_MASTER.dwg Stag Brewery West end 22-09-16 Pt1. dwg Stag Brewery West end 23-09-16.dwg The Ship PH.dwg Jolly Gardeners.dwg Received 11/10/16

## EB7 Ltd

Site Photographs Ordnance Survey

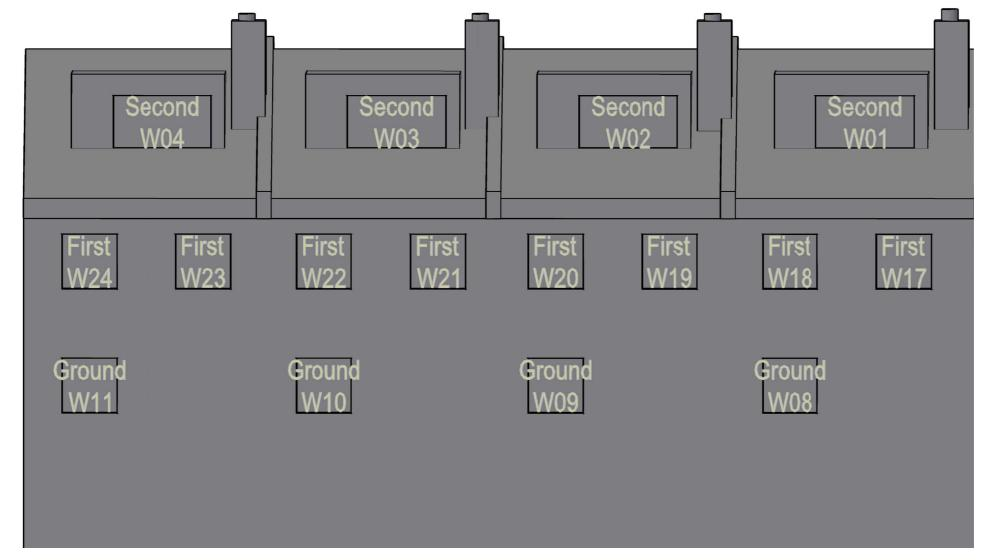
Project The Stag Brewery SW14 7ET London

Title 3-9 Waldeck Road Window Map

Drawn AA Checked -
Date 29/01/2018 Rel no. 07

Drawing no.







Sources of information

### **SQUIRE & PARTNERS**

3DView-{3D-kh}.dwg Received 04/01/18

#### **APR SERVICES**

Topographical Survey.pdf Received 22/09/16

#### CLOUD 10

Stag Brewery East end 15-09-16.dwg 11263\_Stag Brewery\_MASTER.dwg Stag Brewery West end 22-09-16 Pt1. Stag Brewery West end 23-09-16.dwg The Ship PH.dwg Jolly Gardeners.dwg Received 11/10/16

### EB7 Ltd

Site Photographs Ordnance Survey

Project The Stag Brewery SW14 7ET London

3-9 Waldeck Road Window Map

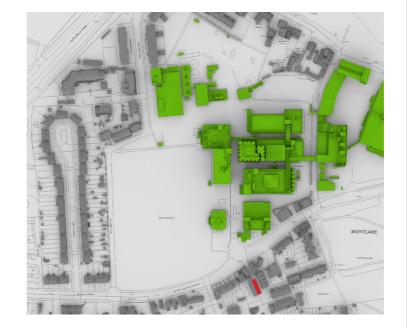
29/01/2018

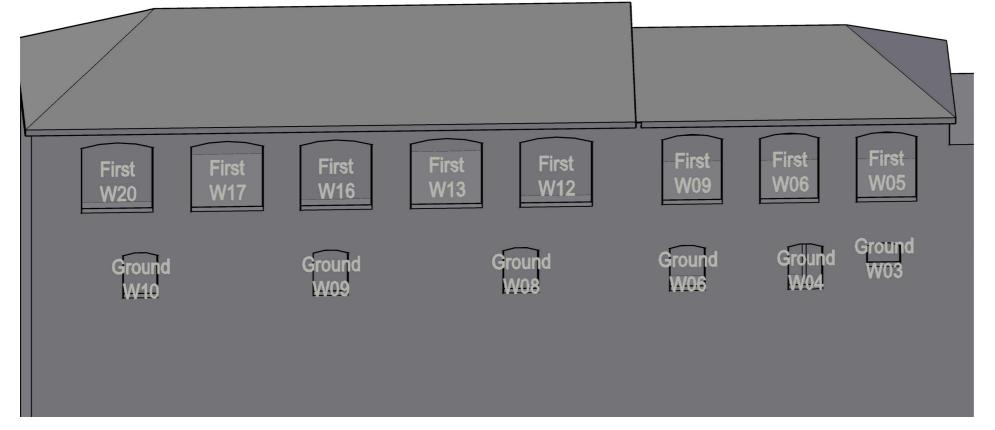
Checked AA Rel no.

Drawing no.

2201-WM33

07







Sources of information

### **SQUIRE & PARTNERS**

3DView-{3D-kh}.dwg Received 04/01/18

#### **APR SERVICES**

Topographical Survey.pdf Received 22/09/16

#### CLOUD 10

Stag Brewery East end 15-09-16.dwg 11263\_Stag Brewery\_MASTER.dwg Stag Brewery West end 22-09-16 Pt1. dwg Stag Brewery West end 23-09-16.dwg The Ship PH.dwg Jolly Gardeners.dwg Received 11/10/16

### EB7 Ltd

Site Photographs Ordnance Survey

Project The Stag Brewery SW14 7ET London

> 2-10 Waldeck Road Window Map

Drawn AA Checked -
Date 29/01/2018 Rel no. 07

Drawing no.







Sources of information

## **SQUIRE & PARTNERS**

3DView-{3D-kh}.dwg Received 04/01/18

# **APR SERVICES**

Topographical Survey.pdf Received 22/09/16

### CLOUD 10

Stag Brewery East end 15-09-16.dwg 11263\_Stag Brewery\_MASTER.dwg Stag Brewery West end 22-09-16 Pt1. dwg Stag Brewery West end 23-09-16.dwg The Ship PH.dwg Jolly Gardeners.dwg Received 11/10/16

### EB7 Ltd

Site Photographs Ordnance Survey

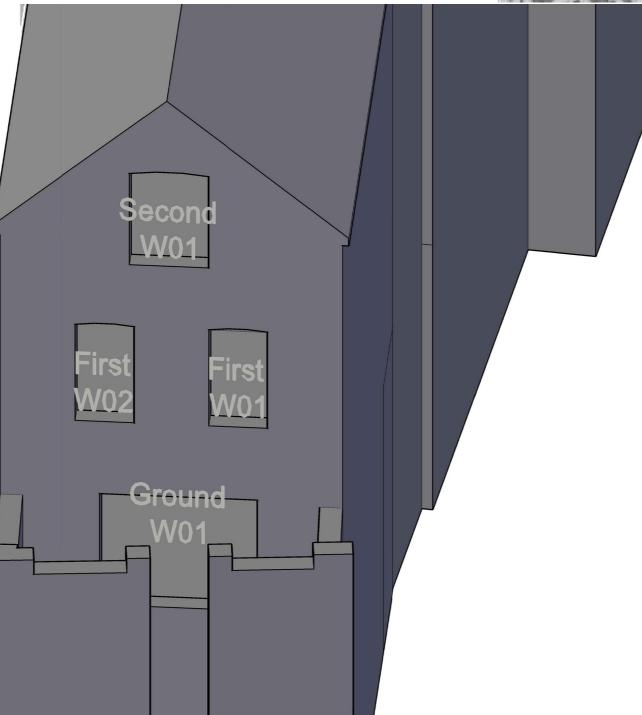
Project The Stag Brewery SW14 7ET London

> e 2-10 Waldeck Road Window Map

Drawn AA Checked -
Date 29/01/2018 Rel no. 07

Drawing no.







Sources of information

## **SQUIRE & PARTNERS**

3DView-{3D-kh}.dwg Received 04/01/18

## **APR SERVICES**

Topographical Survey.pdf Received 22/09/16

### CLOUD 10

Stag Brewery East end 15-09-16.dwg 11263\_Stag Brewery\_MASTER.dwg Stag Brewery West end 22-09-16 Pt1. dwg Stag Brewery West end 23-09-16.dwg The Ship PH.dwg Jolly Gardeners.dwg Received 11/10/16

## EB7 Ltd

Site Photographs Ordnance Survey

Project The Stag Brewery SW14 7ET London

> 2-10 Waldeck Road Window Map

Drawn AA Checked -
Date 29/01/2018 Rel no. 07

Drawing no.