

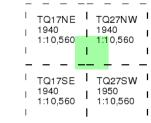


Ordnance Survey Plan Published 1940 - 1950

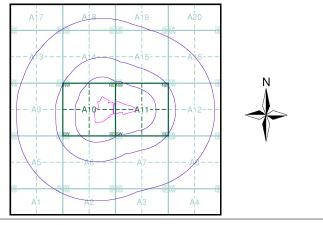
Source map scale - 1:10,000

The historical maps shown were reproduced from maps predominantly held at the scale adopted for England, Wales and Scotland in the 1840's. In 1854 the 1:2,500 scale was adopted for mapping urban areas; these maps were used to update the 1:10,560 maps. The published date given therefore is used to update the 1:10,500 maps. The published date given therefore is often some years later than the surveyed date. Before 1938, all OS maps were based on the Cassini Projection, with independent surveys of a single county or group of counties, giving rise to significant inaccuracies in outlying areas. In the late 1940's, a Provisional Edition was produced, which updated the 1:10,560 mapping from a number of sources. The maps appear unfinished - with all military camps and other strategic sites removed. These maps were initially overprinted with the National Grid. In 1970, the first 1:10,000 maps were produced using the Transverse Mercator Projection. The revision process continued until recently, with new editions appearing every 10 years or so for urban areas.

Map Name(s) and Date(s)



Historical Map - Slice A



Order Details

Order Number: 89303208_1_1 Customer Ref: WIE10667-100 National Grid Reference: 520360, 175990

Slice:

Site Area (Ha): Search Buffer (m): 8.56 1000

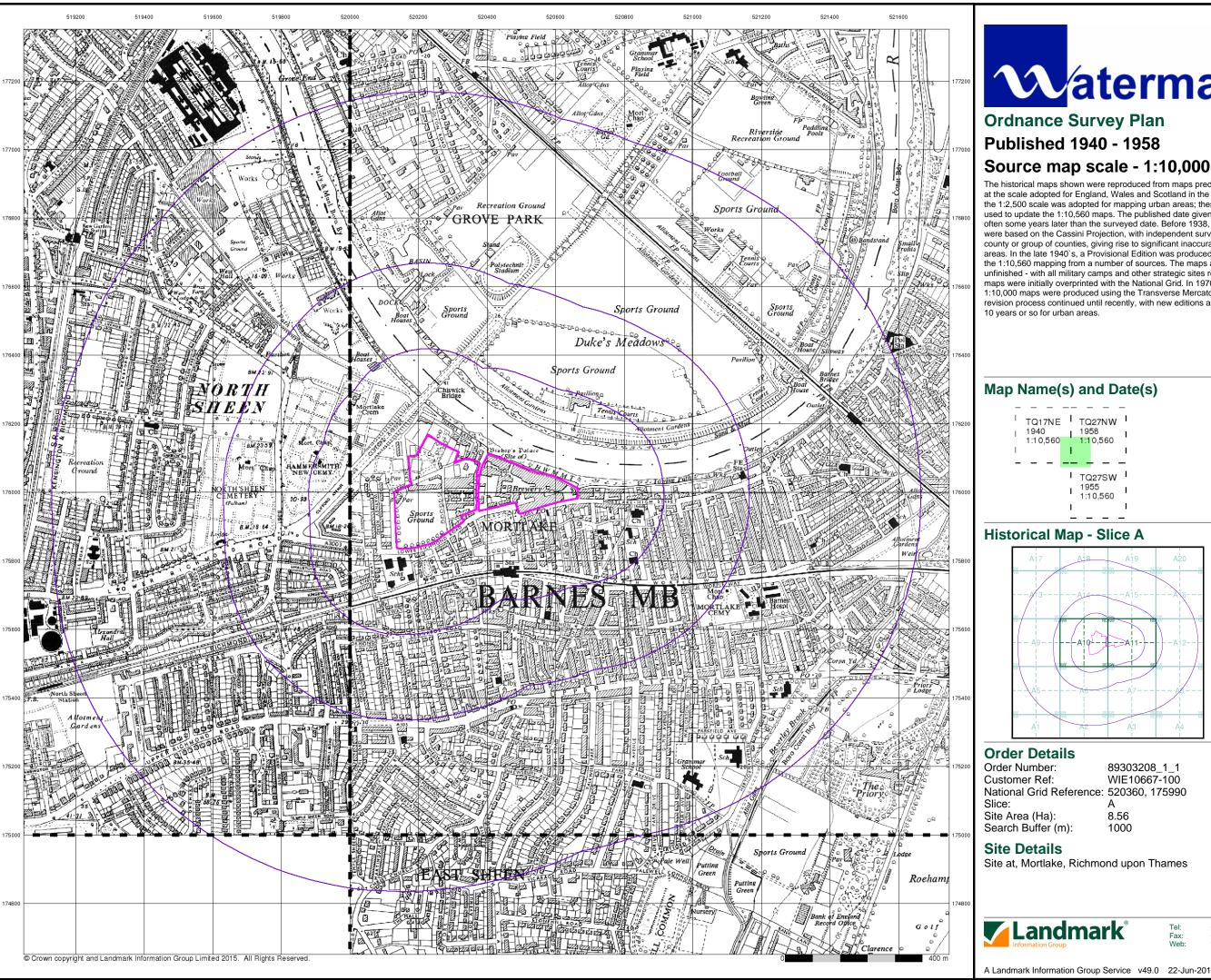
Site Details

Site at, Mortlake, Richmond upon Thames



0844 844 9952

A Landmark Information Group Service v49.0 22-Jun-2016 Page 14 of 27



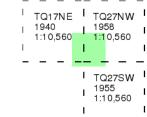


Ordnance Survey Plan Published 1940 - 1958


The historical maps shown were reproduced from maps predominantly held at the scale adopted for England, Wales and Scotland in the 1840's. In 1854 the 1:2,500 scale was adopted for mapping urban areas; these maps were used to update the 1:10,560 maps. The published date given therefore is often some years later than the surveyed date. Before 1938, all OS maps were based on the Cassini Projection, with independent surveys of a single county or group of counties, giving rise to significant inaccuracies in outlying areas. In the late 1940's, a Provisional Edition was produced, which updated the 1:10,560 mapping from a number of sources. The maps appear unfinished - with all military camps and other strategic sites removed. These

maps were initially overprinted with the National Grid. In 1970, the first 1:10,000 maps were produced using the Transverse Mercator Projection. The revision process continued until recently, with new editions appearing every 10 years or so for urban areas.

Map Name(s) and Date(s)



Historical Map - Slice A



Order Details

Order Number: 89303208_1_1 Customer Ref: WIE10667-100 National Grid Reference: 520360, 175990

Site Area (Ha): Search Buffer (m): 8.56 1000


Site Details

Site at, Mortlake, Richmond upon Thames



0844 844 9952

A Landmark Information Group Service v49.0 22-Jun-2016 Page 15 of 27





Historical Aerial Photography

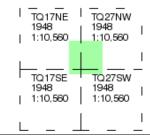
Published 1948

Source map scale - 1:10,560

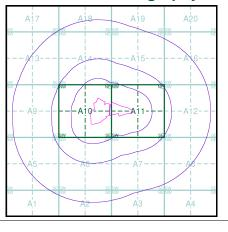
The Historical Aerial Photos were produced by the Ordnance Survey at a scale of 1:1,250 and 1:10,560 from Air Force photography. They were produced between 1944 and 1951 as an interim measure, pending preparation of conventional mapping, due to post war resource shortages. New security measures in the 1950's meant that every photograph was rechecked for potentially unsafe information with security sites replaced by fake fields or clouds. The original editions were withdrawn and only later made available after a period of fifty years although due to the accuracy of the editing, without viewing both revisions it is not easy to spot the edits. Where available Landmark have included both revisions.

© Landmark Information Group and/or Data Suppliers 2010

Map Name(s) and Date(s)



Historical Aerial Photography - Slice A



Order Details

Order Number: 89303208_1_1
Customer Ref: WIE10667-100
National Grid Reference: 520360, 175990

Slice:

Site Area (Ha): 8.56 Search Buffer (m): 1000

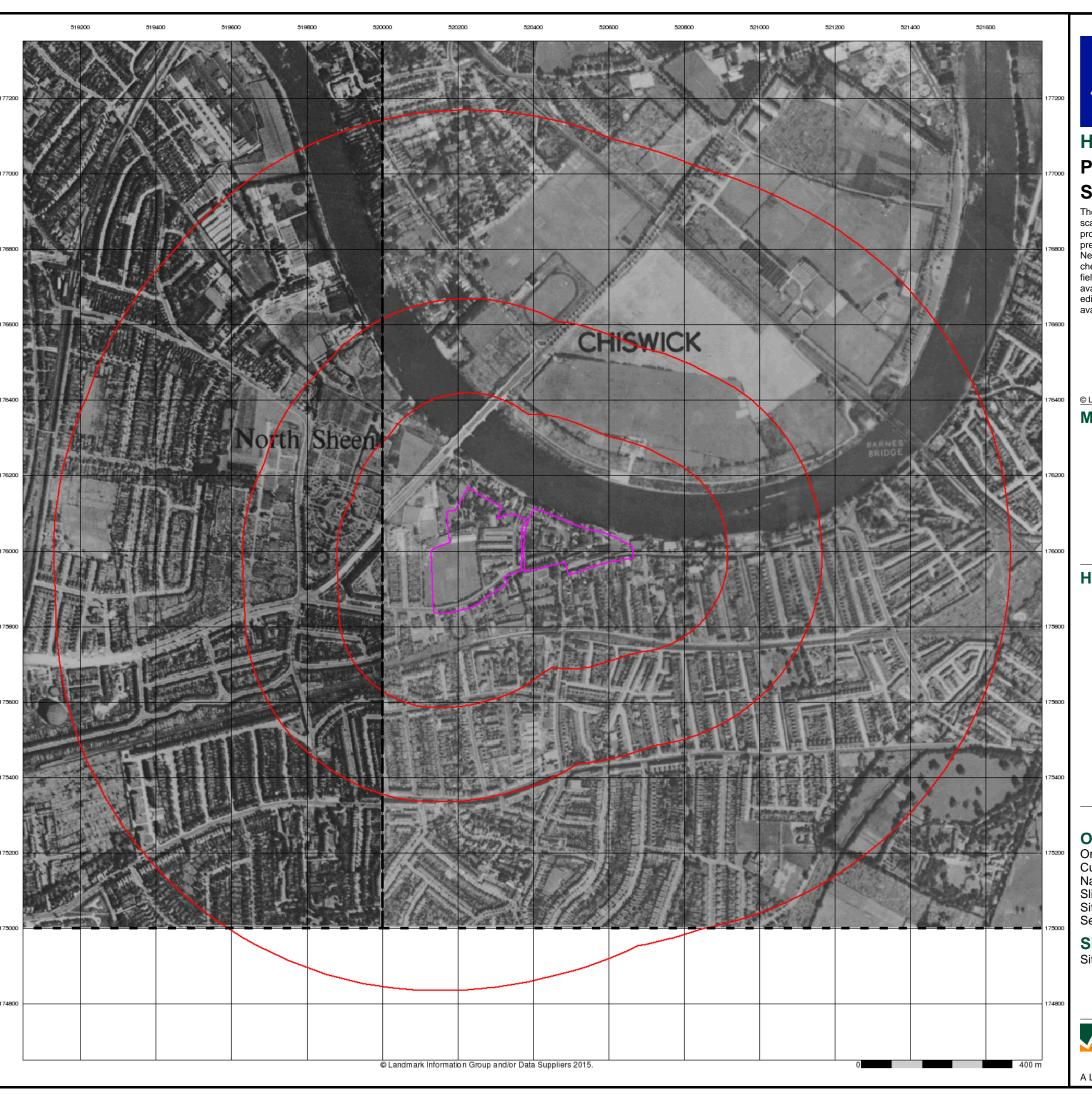
Site Details

Site at, Mortlake, Richmond upon Thames



l: 0844 844 9952 x: 0844 844 9951 eb: www.envirocheck

A Landmark Information Group Service v49.0 22-Jun-2016 Page 16 of 27





Historical Aerial Photography

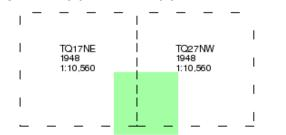
Published 1948

Source map scale - 1:10,560

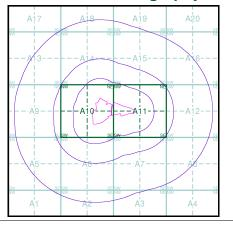
The Historical Aerial Photos were produced by the Ordnance Survey at a scale of 1:1,250 and 1:10,560 from Air Force photography. They were produced between 1944 and 1951 as an interim measure, pending preparation of conventional mapping, due to post war resource shortages. New security measures in the 1950's meant that every photograph was rechecked for potentially unsafe information with security sites replaced by fake fields or clouds. The original editions were withdrawn and only later made available after a period of fifty years although due to the accuracy of the editing, without viewing both revisions it is not easy to spot the edits. Where available Landmark have included both revisions.

© Landmark Information Group and/or Data Suppliers 2010.

Map Name(s) and Date(s)



Historical Aerial Photography - Slice A



Order Details

Order Number: 89303208_1_1 Customer Ref: WIE10667-100 National Grid Reference: 520360, 175990

Slice:

Site Area (Ha): 8.56 Search Buffer (m): 1000

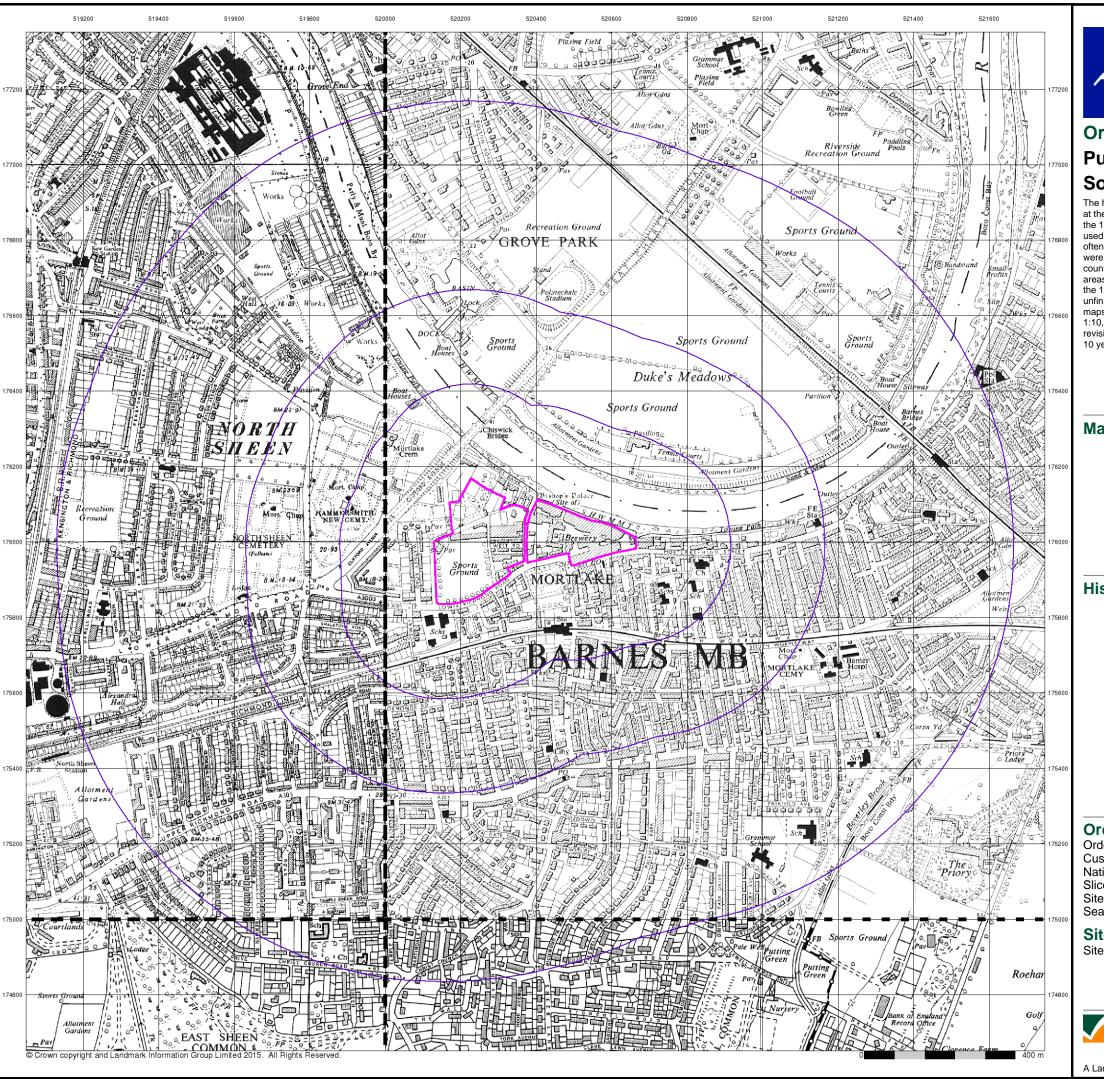
Site Details

Site at, Mortlake, Richmond upon Thames



el: 0844 844 9952 ax: 0844 844 9951 eb: www.envirocheck.

A Landmark Information Group Service v49.0 22-Jun-2016 Page 17 of 27



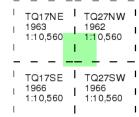


Ordnance Survey Plan Published 1962 - 1966


Source map scale - 1:10,000

The historical maps shown were reproduced from maps predominantly held at the scale adopted for England, Wales and Scotland in the 1840's. In 1854 the 1:2,500 scale was adopted for mapping urban areas; these maps were used to update the 1:10,560 maps. The published date given therefore is often some years later than the surveyed date. Before 1938, all OS maps were based on the Cassini Projection, with independent surveys of a single county or group of counties, giving rise to significant inaccuracies in outlying areas. In the late 1940's, a Provisional Edition was produced, which updated the 1:10,560 mapping from a number of sources. The maps appear unfinished - with all military camps and other strategic sites removed. These maps were initially overprinted with the National Grid. In 1970, the first 1:10,000 maps were produced using the Transverse Mercator Projection. The revision process continued until recently, with new editions appearing every 10 years or so for urban areas.

Map Name(s) and Date(s)



Historical Map - Slice A



Order Details

Order Number: 89303208_1_1
Customer Ref: WIE10667-100
National Grid Reference: 520360, 175990

lice:

Site Area (Ha): 8.56 Search Buffer (m): 1000

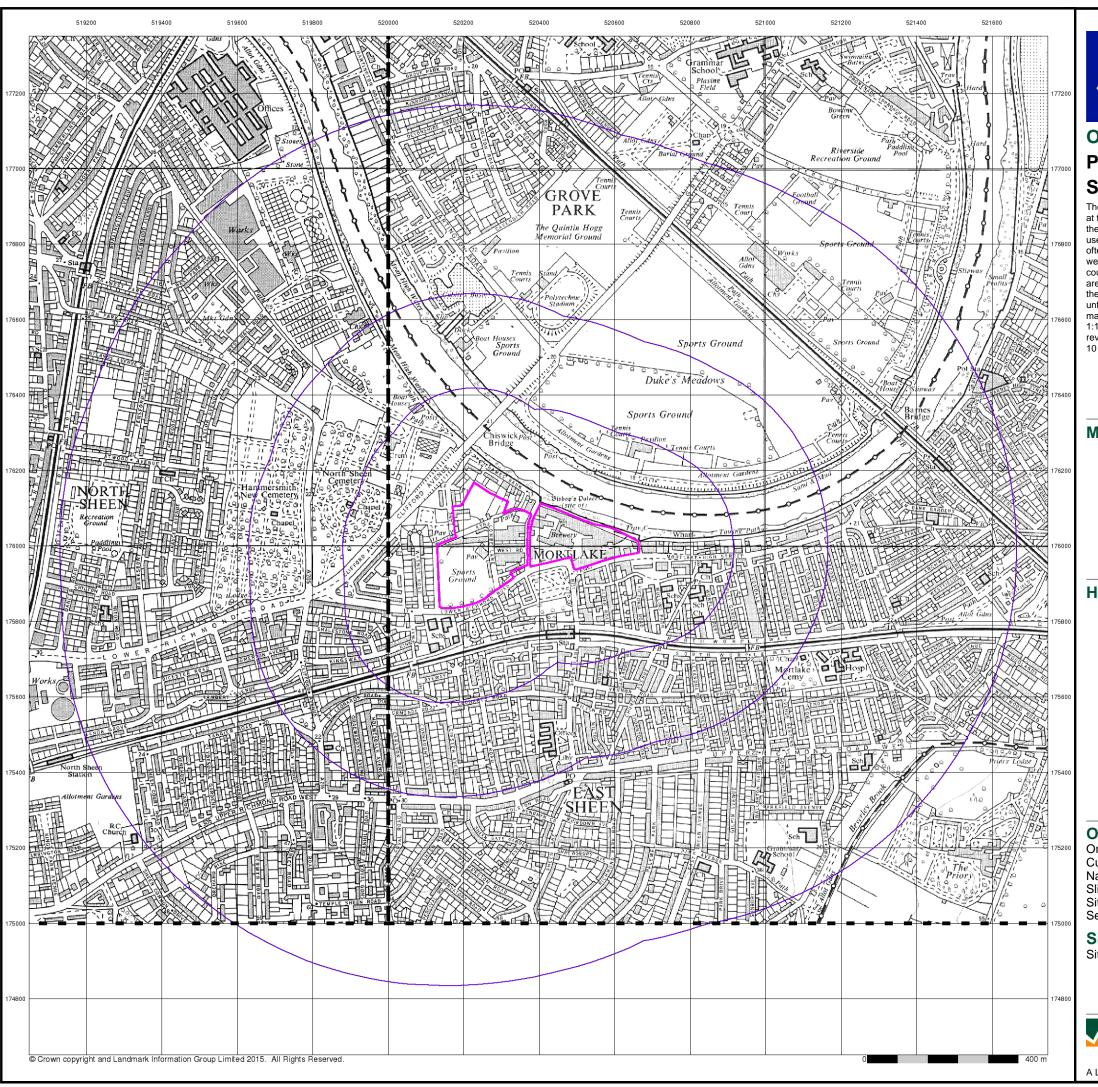
Site Details

Site at, Mortlake, Richmond upon Thames



el: 0844 844 9952 x: 0844 844 9951 eb: www.envirocheck.

A Landmark Information Group Service v49.0 22-Jun-2016 Page 18 of 27



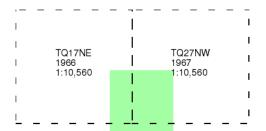


Ordnance Survey Plan

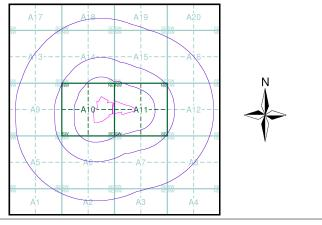
Published 1966 - 1967 Source map scale - 1:10,000

The historical maps shown were reproduced from maps predominantly held at the scale adopted for England, Wales and Scotland in the 1840's. In 1854 the 1:2,500 scale was adopted for mapping urban areas; these maps were used to update the 1:10,560 maps. The published date given therefore is often some years later than the surveyed date. Before 1938, all OS maps were based on the Cassini Projection, with independent surveys of a single county or group of counties, giving rise to significant inaccuracies in outlying areas. In the late 1940's, a Provisional Edition was produced, which updated the 1:10,560 mapping from a number of sources. The maps appear unfinished - with all military camps and other strategic sites removed. These maps were initially overprinted with the National Grid. In 1970, the first 1:10,000 maps were produced using the Transverse Mercator Projection. The revision process continued until recently, with new editions appearing every 10 years or so for urban areas.

Map Name(s) and Date(s)



Historical Map - Slice A



Order Details

Order Number: 89303208_1_1
Customer Ref: WIE10667-100
National Grid Reference: 520360, 175990

Slice:

Site Area (Ha): 8.56 Search Buffer (m): 1000

Site Details

Site at, Mortlake, Richmond upon Thames



ol: 0844 844 9952 ox: 0844 844 9951 eb: www.envirocheck.

A Landmark Information Group Service v49.0 22-Jun-2016 Page 19 of 27