

Area Analysis

Existing Considerations



1 3 Existing buildings to the West of the plot looking North on Aberfeldy Street



28 Loren Apartments to the South West of the plot showing the existing party wall condition.




kirkmichael Road looking South 4



5 Lansbury Gardens looking North

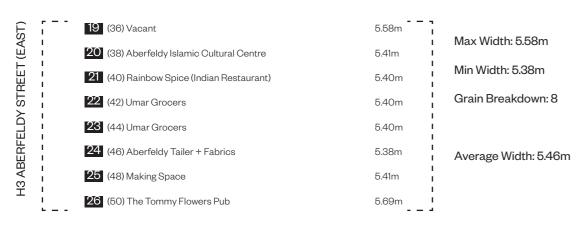
6 Lansbury Gardens existing parking looking South-West



Area Analysis

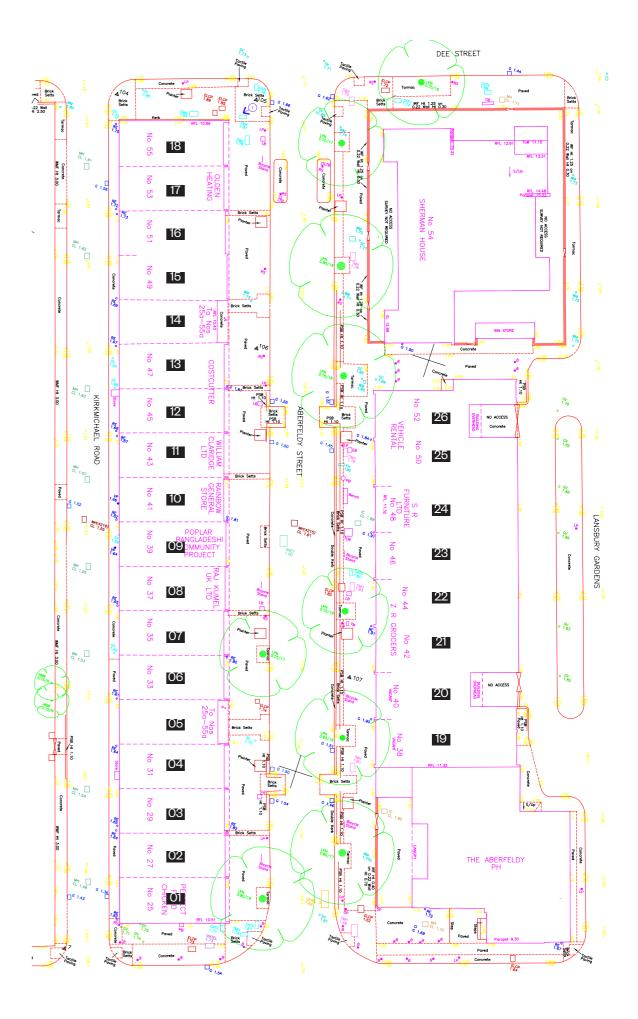
Existing Retail Use

Image: Sector		UNIT NUMBER + CURRENT USE	WIDTH	
U(41) Vacant5.16m11(43) Vacant5.16m12(45) Londis5.14m13(47) Londis5.27m13(47) Londis5.27m14Residential Entrance4.90m15(49) Culloden Bangladeshi Parents Association5.38m16(51) Culloden Bangladeshi Parents Association5.03m17(53) Workshop5.13m18(55) Miu Valley Takeaway5.24m	H1 + H2 ABERFELDY STREET (WEST)	 (25) Perfect Fried Chicken (27) The People Speak (30) (29) Boxing Club (31) Barry's Newsagent + Off Licence (33) Barry's Newsagent + Off Licence (35) Residential Entrance (36) (33) Limehouse Dry Cleaning + Laundry (7) (35) Britannia Pharmacy (36) (37) Raj Rumel Ltd (39) Poplar Bangladeshi Community Project (41) Vacant (43) Vacant (45) Londis (47) Londis (49) Culloden Bangladeshi Parents Association (5) (53) Workshop 	5.24m - 5.13m - 5.14m - 5.14m - 5.14m - 5.14m - 5.14m - 5.14m - 5.13m - 5.14m - 5.15m - 5.17m Max Width: 5.27 5.12m Min Width: 4.90 5.15m - 5.16m Grain Breakdow 5.16m - 5.17m Average Width: 6.27m Approx Unit De 4.90m - 5.38m - 5.03m - 5.13m -	0m vn: 18 5.15m



Existing Aberfeldy Street Retail Uses

Survey Plan of Aberfeldy Street Ground Level



Aberfeldy Village Masterplan | Design and Access Statement: Detailed Proposals Revision A

Ø

DDS]÷

11

11

