

SUPPLEMENTARY INFORMATION:

These drawings reflect the current position of the scheme development at RIBA Stage 2, they should be read in conjunction with the following information prepared

Drawings should be read in conjunction with information prepared by other

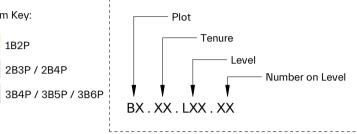
These drawings combine survey and site information produced by others and as such

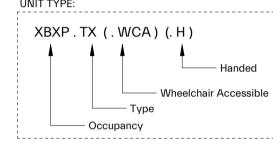
Existing site information, context, surrounding infrastructure, neighboring building extents and plots are derived from 2D Surveys, produced by:

Date of creation: 17.12.2020 / 14.01.2021 / 09.12.2019

The application boundary has been derived by title plan and land ownership reports

Spot levels are defined as AOD and reflected in metres

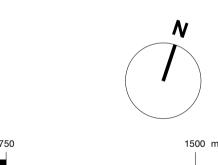




P06 25-01-2023 Planning Addendum 2 Stair Adjustments

18-10-2022 GLA Stg. 1 w. Plot F Unit Amendments

25-03-2022 Planning Revision A



OUTLINE PROPOSALS APPLICATION BOUNDARY
DETAILED PROPOSALS APPLICATION BOUNDARY
DETAILED PROPOSALS APPLICATION PLOT LOCATOR

- All dimensions to be checked on site by the Contractor - And such dimensions to be their responsibility - Report all drawing errors and omissions to the Architect

PLOT F - PROPOSED SEVENTH FLOOR PLAN

As indicated @ A1

project originator zone level type role number revision A303 MCO BF 07 DR A 06117 P06