

These drawings reflect the current position of the scheme development at RIBA Stage 2, they should be read in conjunction with the following information such should be verified for accuracy. prepared by Morris+Company:

Drawings should be read in conjunction with information prepared by other consultants (where applicable): - Landscape Design Drawings: (LDA) - Structural Engineers Drawings and Specification. (MEINHARDT)
- MEP Engineers Drawings and Specification. (MEINHARDT)

- Aberfeldy Village, Phase A, Design and Access Statement

These drawings combine survey and site information produced by others and as

Existing site information, context, surrounding infrastructure, neighboring building extents and plots are derived from 2D Surveys, produced by:

'Sumo Services Ltd'

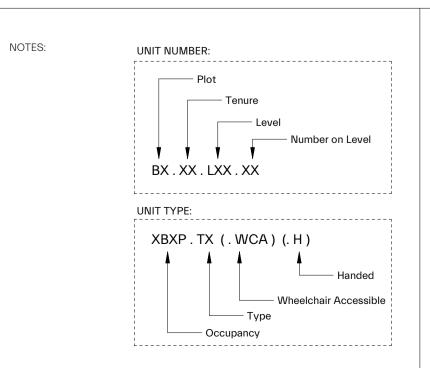
Drawing numbers: SOR018502 / SOR018561/ SOR016539
Date of creation: 17.12.2020 / 14.01.2021 / 09.12.2019

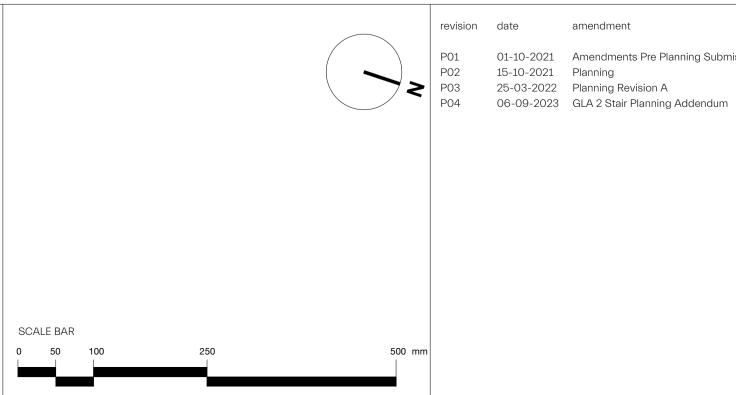
'Aworth Survey Consultants' Drawing numbers: 3553-2/5/6/7

Date of creation: 18.12.2009 The application boundary has been derived by title plan and land ownership reports and produced by:

Velocity Transport Drawing no: 4060-1100-T-023 Produced: Dec 20

Spot levels are defined as AOD and reflected in metres

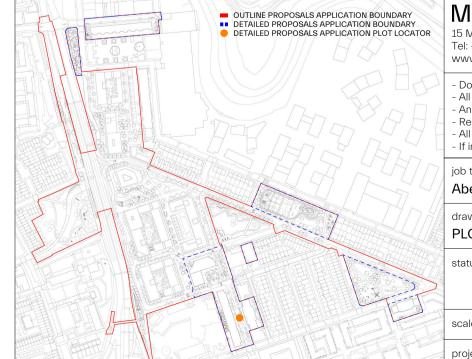




amendment

15-10-2021 Planning

01-10-2021 Amendments Pre Planning Submission



MORRIS+COMPANY 15 Mare Street, London, E8 3QE Tel: +44 (0)20 7566 7440 www.morrisand.company

- Do not scale from this drawing - All dimensions to be checked on site by the Contractor

- And such dimensions to be their responsibility
 - Report all drawing errors and omissions to the Architect
 - All dimensions in millimeters unless noted otherwise
 - If in doubt ask Contract Administrator

Aberfeldy Village drawing title / location PLOT H1/H2 - PROPOSED SR UNIT LAYOUTS status S2 - FOR INFORMATION

As indicated @ A1 project originator zone level type role number status - revision

A303 MCO BH ZZ DR A 06430 P04