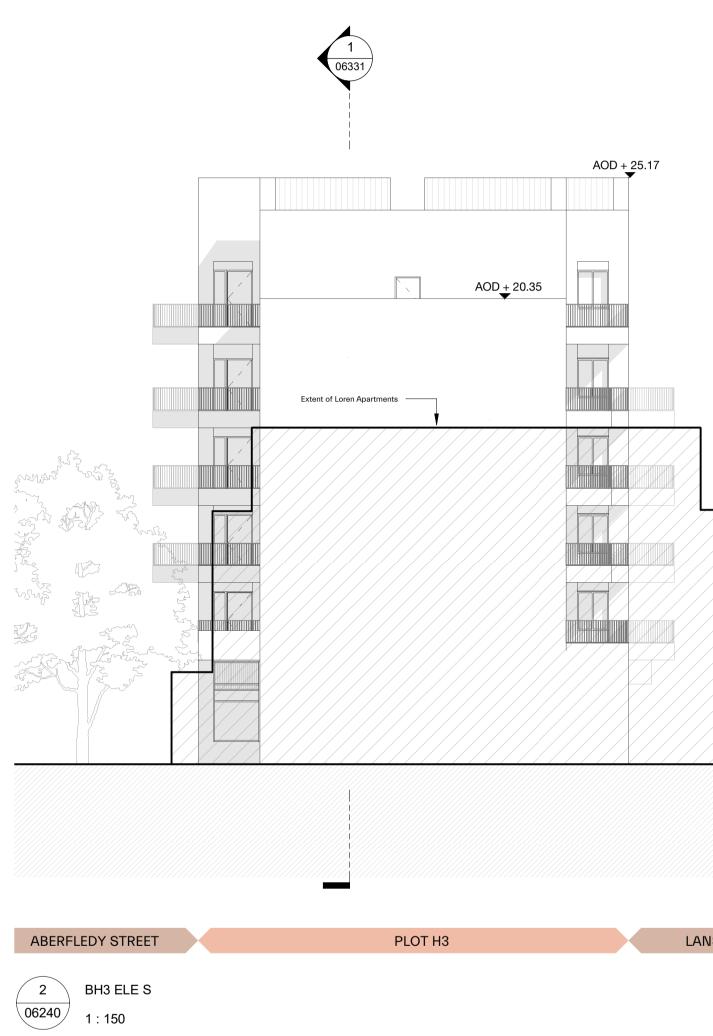



SUPPLEMENTARY INFORMATION:	EXTENTS AND BOUNDARIES:	NOTES:
 These drawings reflect the current position of the scheme development at RIBA Stage 2, they should be read in conjunction with the following information prepared by Morris+Company: Aberfeldy Village, Phase A, Design and Access Statement Drawings should be read in conjunction with information prepared by other consultants (where applicable): Landscape Design Drawings: (LDA) Structural Engineers Drawings and Specification. (MEINHARDT) MEP Engineers Drawings and Specification. (MEINHARDT) 	 These drawings combine survey and site information produced by others and as such should be verified for accuracy. Existing site information, context, surrounding infrastructure, neighboring building extents and plots are derived from 2D Surveys, produced by: 'Sumo Services Ltd' Drawing numbers: SOR018502 / SOR018561/ SOR016539 Date of creation: 17.12.2020 / 14.01.2021 / 09.12.2019 'Aworth Survey Consultants' Drawing numbers: 3553-2/5/6/7 Date of creation: 18.12.2009 The application boundary has been derived by title plan and land ownership reports and produced by: Velocity Transport Drawing no: 4060-1100-T-023 Produced: Dec 20 Spot levels are defined as AOD and reflected in metres 	

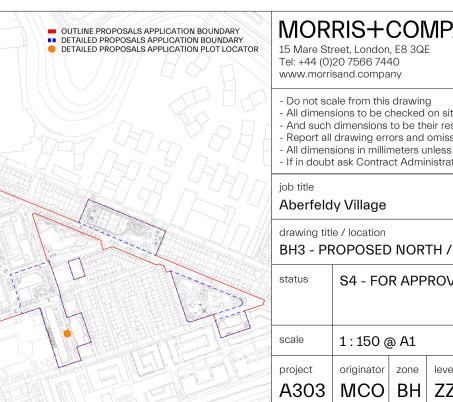






AOD + 1.90

LANSBURY GARDENS



MORRIS+COMPANY

- Do not scale from this drawing
 All dimensions to be checked on site by the Contractor
 And such dimensions to be their responsibility
 Report all drawing errors and omissions to the Architect
 All dimensions in millimeters unless noted otherwise
 If in doubt ask Contract Administrator

job title Aberfeldy Village

drawing title / location BH3 - PROPOSED NORTH / SOUTH ELEVATION

29										
TO ALT	status	S4 - FOR APPROVAL								
1 11 11 1100										
TT III	scale	1 : 150 @ A1								
118	project	originator	zone	level	type	role	number	status - revisior		
1 1. H. P. St.	A303	MCO	BH	ZZ	DR	А	06240	P03		
© Morris+Company Ltd.										